### MINUTES OF MEETING OF BOARD OF DIRECTORS FEBRUARY 18, 2021

THE STATE OF TEXAS	§
COUNTY OF HARRIS	§
HARRIS COUNTY MUNICIPAL UTILITY DISTRICT NO. 132	§

The Board of Directors (the "Board") of Harris County Municipal Utility District No. 132 (the "District") convened for its regular session on February 18, 2021 at 3:00 p.m. via videoconference and teleconference in compliance with guidelines promulgated by the Texas Attorney General for use during the COVID-19 statewide disaster in connection with the temporary suspension of certain provisions of the Open Meetings Laws approved by the Office of the Governor of Texas. The President conducted a roll call of the directors named below:

Tim Stine, President
Don House, Vice President
Jerrel Holder, Secretary
Michael Whitaker, Assistant Secretary
Gregg Mielke, Assistant Secretary

All directors were present. The President determined the following additional persons were present: Mr. Nick Bailey of BGE, Inc. ("BGE"), engineers for the District; Ms. Lina Loaiza of Bob Leared Interests, Tax Assessor and Collector for the District; Ms. Karrie Kay of Myrtle Cruz, Inc.("MCI"), bookkeepers for the District; Mr. Allen Jenkins of Inframark ("Inframark"), operator of the District's facilities; and Ms. Kathleen Ellison and Ms. Jane Maher of Norton Rose Fulbright US LLP ("NRF"), attorneys for the District.

Pursuant to Section 551.054, Texas Gov't Code, as modified by the temporary suspension of certain provisions thereof, notice of the meeting was posted on the District's website within the time limits prescribed by law. A certificate of such posting is attached hereto as *Exhibit A*. The agenda packet was posted on the website as items became available in compliance with the guidelines issued by the Texas Attorney General.

**Call to Order.** The President called the meeting to order. He noted that the meeting was being held by videoconference and teleconference in accordance with federal, state and county directives to slow the spread of COVID-19 by avoiding meetings that bring people together. He said the notice of the meeting included a toll-free dial-in number for members of the public to call so they can hear the meeting and address the Board. He noted that the meeting was being recorded and a recording would be available upon public request. The President then set out guidelines for the conduct of the meeting. He asked each speaker to identify themselves before speaking. He then proceeded with the meeting business:

- 1. **Public Comments**. There were no public comments.
- 2. **Review Tax Collector's Report and authorize payment of certain bills.** The President recognized Ms. Loaiza, who presented the Tax Assessor and Collector's Report, previously distributed to the Board, a copy of which is attached hereto as *Exhibit B*. She reported that 99.24% of the District's 2019 taxes and 95.5% of the District's 2020 taxes had been collected

51173014.2

to date.

Upon motion by Director Mielke, seconded by Director Whitaker, after full discussion and the question being put to the Board, the Board voted unanimously to approve the Tax Assessor and Collector's Report and to authorize payment of check numbers 1624 through 1628 from the Tax Account to the persons, in the amounts, for the purposes stated in the report.

3. **Review Bookkeeper's Report, authorize payment of bills and approve Investment Report.** The President recognized Ms. Kay, who reviewed a list of checks for the Board's approval. A copy of the Bookkeeper's Report, the Investment Report, and the Deposit Collateral Report is attached hereto as *Exhibit C*.

Upon motion by Director House, seconded by Director Whitaker, after full discussion and the question being put to the Board, the Board voted unanimously to accept the Bookkeeper's Report and to authorize payment of check numbers 11000 through 11020 from the Operating Account to the persons, in the amounts, and for the purposes stated therein.

- 4. **Minutes.** Proposed minutes of the meeting of January 21, 2021, previously distributed to the Board, were presented for approval. Upon motion by Director Mielke, seconded by Director Whitaker, after full discussion and the question being put to the Board, the Board voted unanimously to approve the minutes of the meeting of January 21, 2021, as presented.
- 5. **Resolution Approving Additional Meeting Place.** The President recognized Ms. Ellison, who presented to and reviewed with the Board the Resolution Designating an Additional Meeting Place of the Board (the "Resolution"), a copy of which is attached hereto as *Exhibit D*. She stated that the Resolution designates the Operations Building at the Atascocita Wastewater Treatment Plant as an additional meeting place of the Board.

Upon motion by Director Mielke, seconded by Director House, after full discussion and the question being put to the Board, the Board voted unanimously to approve the Resolution.

- 6. Review Operations Report and authorize District maintenance and termination of delinquent account. The President recognized Mr. Jenkins, who reviewed the Operations Report for January 2021, a copy of which is attached as *Exhibit E*. He reported an 87.35% accountability for the period December 30, 2020 through January 27, 2021.
  - Mr. Jenkins reviewed the Major Maintenance Summary for January 2021.
- Mr. Jenkins reported that the motor rebuild for the generator at Lift Station No. 1 is currently on hold due to the contractor not being able to order pistons from the manufacturer because the manufacturer is out of businesses. He said that Inframark can look into other manufacturers to rebuild the pistons. He noted the current motor configuration is no longer produced, so the District cannot replace the motor. He stated that another option for the District would be to buy a Blue Star natural gas generator, which costs approximately \$200,000. He reported that the generator has a five year warranty. Discussion ensued. Mr. Bailey stated that BGE can coordinate with Inframark on the generator options, and that BGE can solicit bids for an alternative generator. It was the consensus of the Board to authorize Inframark to research other manufacturers who can provide pistons, and for BGE to solicit bids for an alternative generator.

Mr. Jenkins stated that he received the notices regarding not putting grease down the kitchen drain or flushing wipes down the toilet. He stated that the notices will be mailed to all residents shortly.

Mr. Jenkins and Director Whitaker updated the Board on Mr. Jeremy Williams' complaint about water quality at his home, located at 20110 Atascocita Lake Drive. Director Whitaker stated that since his line was retapped, Mr. Williams stated his water quality has improved and that he has no complaints. Discussion ensued. It was the consensus of the Board to authorize Inframark to return to opening the valve at the end of the street and flushing the lines once a month.

Director Whitaker discussed the smart meters and the number of accounts which have a leak detect notice on the system. Mr. Jenkins stated that Inframark can prepare reports and notify the residents who have a leak detect notice. Upon motion by Director House, seconded by Director Whitaker, after full discussion and the question being put to the Board, the Board voted unanimously to authorize Inframark to provide monthly notices to residents who have a leak detect notice on the system of at least five gallons per hour.

Mr. Jenkins reviewed the delinquent list. He reported that 73 letters were mailed, 16 delinquent tags were hung, and that 7 accounts were disconnected for non-payment. He requested authorization to write off one account totaling \$0.60 and to send one account totaling \$67.04 to Collections Unlimited of Texas.

Upon motion by Director Mielke, seconded by Director House, after full discussion and the question being put to the Board, the Board voted unanimously: (1) to approve the Operations Report and to disconnect delinquent accounts in accordance with the Rate Order; (2) to write off one account totaling \$0.60; and (3) to turn one account over to Collections Unlimited of Texas in the total amount of \$67.04.

- 7. Review Engineer's Report, authorize necessary capital projects and authorize capacity commitments. The President recognized Mr. Bailey, who presented to and reviewed with the Board the Engineer's Report, a copy of which is attached hereto as *Exhibit F*.
- Mr. Bailey stated that BGE has performed all of the annual tank inspections for the year and that BGE plans on rehabbing the Water Plant No. 2 welded Ground Storage Tank and Water Plant No. 1 Hydropneumatic Tank No. 2 next winter.
- Mr. Bailey stated that nine bids were received for the Waterline Replacement, Phase 2. He stated that the lowest bid was submitted by Android Construction Services, LLC in the amount of \$1,875,397.00. He recommended that the construction contract be awarded to Android Construction Services, LLC for the proposed amount.
- Mr. Bailey stated that BGE has started the topo survey and preliminary design work for the Waterline Replacement, Phase 3.
- Mr. Bailey stated that the contractor for the Rehabilitation of Lift Station Nos. 2 and 3, T. Gray Utility & Rehab, continues to work on project submittals since the Notice to Proceed was issued on December 1, 2020.

Mr. Bailey reported on the Bulkhead and Downstream Drainage project at the Wooden Bridge, and stated that BGE is working to set up another site meeting with WadeCon, LLC regarding the timber weir/ bulkhead replacement and the downstream ditch drainage repairs. He noted that with the recent weather event, the schedule will most likely be delayed. He noted that WadeCon, LLC has executed a short form contract for the work and BGE will coordinate their mobilization schedule with the golf course.

Mr. Bailey reviewed the list of areas of potential drainage improvements. He stated that for the Pinehurst of Atascocita Section 1 Drainage improvement, BGE has been evaluating the topographic survey data picked up by the survey crew for the areas around Point Holes 8 and 9. He noted that BGE will prepare some recommended options for reducing the golf course drainage into the Sunny Shores drainage system.

Mr. Bailey reported on the Storm Sewer on Kings River Point and stated that BGE will continue to have discussions with the resident at 21219 Kings River Point adjacent to the side lot storm sewer that was rehabilitated in 2018. He reported that BGE evaluated the recent televising of the line, which showed a significant sag but no breaks in the storm sewer segment between the two manholes. He stated that there does appear to be a break in the connection between the final manhole and the storm sewer segment that outfalls to the lake. Discussion ensued. It was the consensus of the Board to authorize BGE to obtain quotes to repair the break in the connection between the final manhole and the storm sewer segment.

The Board asked Mr. Bailey to come up with a proposal for fixing the issue at the golf course at Spoonwood Drive and Atascocita Shores without relying on golf course personnel.

Mr. Bailey discussed the American Water Infrastructure Act ("AWIA"). He stated that BGE is moving forward with the risk and resilience assessment ("RRA") and expects to have a draft for the Board's review in a couple of months.

Mr. Bailey reported on the Development Plan reviews. He stated that BGE provided an approval letter for a gym addition at Oak Forest Elementary. The President asked that he check with Mr. Froehlich on the fire hydrant standards previously recommended by the Atascocita Fire Department regarding fire hydrants at the property. Mr. Bailey said BGE received plans for a proposed Raising Cane's restaurant and for a proposed buildout for a Kajun King Kitchen Louisiana Style restaurant.

Upon motion by Director Mielke, seconded by Director Whitaker, after full discussion and the question being put to the Board, the Board voted unanimously to: (1) approve the Engineer's Report; and (2) award the construction contract for the Waterline Replacement, Phase 2 to Android Construction Services, LLC in the amount of \$1,875,397.00.

8. Consider FM 1960 Widening issues, including payment for easements and agreements with Texas Department of Transportation. Mr. Bailey provided an update on the FM 1960 widening. He stated that BGE is still waiting on Texas Department of Transportation ("TxDOT") for the revised Standard Utility Agreement.

- 9. **Discuss and take action in connection with District communications and website.** The President requested that Mr. Bailey prepare a website notice regarding the Waterline Replacement, Phase 2 and Phase 3. The President discussed old newsletters posted on the website. It was the consensus of the Board to remove the old documents from the website.
- 10. **Report on AWBD winter conference.** Director Holder reported on the AWBD winter conference.
  - 11. **Other director and consultant reports.** There were no reports.
- 12. Discuss meeting location and take appropriate action, and such other matters as may properly come before it. It was the consensus of the Board to hold the next regular meeting on March 18, 2021 via videoconference.

THERE BEING NO FURTHER BUSINESS TO COME BEFORE THE BOARD, the meeting was adjourned.

\* \*

The above and foregoing minutes were passed and approved by the Board of Directors on March 18, 2021.

President, Board of Directors

ATTEST:

Secretary, Board of Directors

(DISTRICT SEAL)

# HARRIS COUNTY MUNICIPAL UTILITY DISTRICT NO. 132

In light of the Office of the Governor's statewide disaster declaration related to the spread of the COVID-19 virus, and the temporary suspension by the Texas Attorney General of certain provisions of the Texas Open Meetings Act to allow telephonic or videoconference meetings without requiring a physical meeting location open to the public, take notice that the Board of Directors of Harris County Municipal Utility District No. 132 will meet in regular session, via videoconference at 3:00 p.m. on Thursday, February 18, 2021. Meeting documents can be found at https://www.hcmud132.com/.

**VIDEOCONFERENCE MEETING.** You can join by computer or any smart device with the Zoom app. Join Zoom Meeting:

https://nortonrosefulbright.zoom.us/j/93993619165?pwd=NTh6d3llZjlxZWxsTDNJUXhkcFhQUT09

If you decide not to use the Zoom app you can use the dial-in information below to connect by voice with any phone.

— DIAL IN INSTRUCTIONS: CALL TOLL FREE: 1-346-248-7799 MEETING ID: 939 9361 9165 PASSWORD: 578014

At such meeting, the Board will consider and act on the following matters:

- 1. Receive comments from the public (3 minutes maximum per person);
- 2. Approve minutes of meeting of January 21, 2021;
- 3. Approve Tax Assessor and Collector's Report and authorize payment of bills;
- 4. Approve Bookkeeper's Report, authorize payment of bills, review investment report and any necessary changes;
- 5. Resolution Approving Additional Meeting Place;
- 6. Approve Operations Report and authorize District maintenance and termination of delinquent accounts;
- 7. Approve Engineer's Report, authorize necessary capital projects, and authorize capacity commitments:
- 8. Consider FM 1960 Widening issues, including acquisition of easements and agreements with Texas Department of Transportation;
- 9. Discuss and take action in connection with District communications and website;
- 10. Report on AWBD winter conference;
- 11. Other director and consultant reports;
- 12. Discuss meeting location and time and take appropriate action, and such other matters as may properly come before it.



If, during the course of the meeting covered by this Notice, the Board should determine that a closed or executive session of the Board should be held or is required in relation to any agenda item included in this Notice, then such closed or executive meeting or session, as authorized by the Texas Open Meetings Act, will be held by the Board at the date, hour, and place given in this Notice concerning any and all subjects for any and all purposes permitted by Sections 551.071-551.084 of the Texas Government Code and the Texas Open Meetings Act, including, but not limited to, Section 551.071 - for the purpose of a private consultation with the Board's attorney on any or all subjects or matters authorized by law.

### Maher, Jane

From: Russell Lambert <russ@texasnetwork.com>
Sent: Thursday, February 11, 2021 9:10 PM
To: Maher, Jane; The Texas Network
Subject: RE: HCMUD No. 132 February Posting

Posted

https://www.hcmud132.com/meetings/index.html

From: Maher, Jane <jane.maher@nortonrosefulbright.com>

Sent: Thursday, February 11, 2021 9:01 PM

To: The Texas Network < support@texasnetwork.com>

**Cc:** Russell Lambert <russ@texasnetwork.com> **Subject:** HCMUD No. 132 February Posting

Hi Russ,

Please post the attached documents to the website and return the COP at your earliest convenience.

Thanks,

Jane Maher | Senior Paralegal Norton Rose Fulbright US LLP 1301 McKinney, Suite 5100, Houston, Texas 77010-3095, United States Tel +1 713 651 5589 | Fax +1 713 651 5246 jane.maher@nortonrosefulbright.com

### NORTON ROSE FULBRIGHT

Law around the world nortonrosefulbright.com

**CONFIDENTIALITY NOTICE:** This email, including any attachments, is confidential and may be privileged. If you are not the intended recipient please notify the sender immediately, and please delete it; you should not copy it or use it for any purpose or disclose its contents to any other person. Norton Rose Fulbright entities reserve the right to monitor all email communications through their networks.

Norton Rose Fulbright Australia, Norton Rose Fulbright LLP, Norton Rose Fulbright Canada LLP, Norton Rose Fulbright South Africa Inc and Norton Rose Fulbright US LLP are separate legal entities and all of them are members of Norton Rose Fulbright Verein, a Swiss verein. Norton Rose Fulbright Verein helps coordinate the activities of the members but does not itself provide legal services to clients. Details of each entity, with certain regulatory information, are available at nortonrosefulbright.com.

# HARRIS COUNTY M.U.D. #132 TAX ASSESSOR/COLLECTOR'S REPORT

### 1/31/2021

Taxes Receivable: 8/31/2020 \$ 54,487.60 Reserve for Uncollectables ( 32,388.25) Adjustments 22.44 \$ 22,121.79 \$ 492,333.63 Original 2020 Tax Levy Adjustments 89,232.28 581,565.91 Total Taxes Receivable \$ 603,687.70 Prior Years Taxes Collected \$ 4,170.77 2020 Taxes Collected ( 95.5%) \_\_\_\_\_555,513.20 <u>559,683.97</u> Taxes Receivable at: 1/31/2021 \$ 44,003.73 2020 Receivables: Debt Service 26,052.71 Maintenance

### bob leared interests

11111 Katy Freeway, Suite 725 Phone: (713) 932-9011 Houston, Texas 77079-2197 Fax: (713) 932-1150

HARRIS COUNTY	M.U.D. #132	
	Month of 1/2021	Fiscal to Date 6/01/2020 - 1/31/2021
Beginning Cash Balance	\$ 215,422.16	33,636.22
Receipts:		
Current & Prior Years Taxes Penalty & Interest Additional Collection Penalty Stale Dated Checks	306,820.79	553,885.39 1,389.73 1,382.40 239.76 5.81
Bankruptcy Interest Overpayments Funds Pending Certification	7.25	1,215.74 2.40-
Refund - due to adjustments Rendition Penalty Refund Rendition Penalty	220.69 89.55 1.73	9,789.37 140.42 5.29
TOTAL RECEIPTS	\$ 307,140.01	568,051.51
Disbursements:		
Atty's Fees, Delq. collection CAD Quarterly Assessment Publications, Legal Notice Refund - due to adjustments Refund - due to overpayments Tax A/C Bond Premium Transfer to General Fund Tax Assessor/Collector Fee Rendition Penalty CAD Portion Computer Cost Postage Tax Certificates Audit Preparation Additional Services - BLI Records Maintenance	55.61 1,064.38 190,000.00 2,245.45 339.48	1,277.27 3,173.00 850.90 13,734.52 1,206.88 400.00 230,000.00 17,883.80 10.05 35.00 2,425.85 30.00 200.00 325.00 90.00
Copies Supp/Corr/Name Chgs Envelopes Envelopes - May Del Stmts Tax Lien Transfers Check Cost Delinquent Report Assistance Positive Pay SB 2 Compliance	149.10 25.00 110.00	317.61 207.30 54.30 25.00 128.10 310.00 200.00 260.00
TOTAL DISBURSEMENTS	(\$ 194,019.02)	( 273,144.58)
CASH BALANCE AT: 1/31/2021	\$ 328,543.15	328,543.15

### Disbursements for month of February, 2021

Check #	Payee	Description		Amount
1624 1625 1626 1627 1628	W/T to General Fund 2/23/21 Humble Willis LP Hernandez Emanuel Tibbs James P III & Kim S Domino's Pizza #6811 Bob Leared	Transfer to General Fund Refund - due to adjustments Refund - due to adjustments Refund - due to adjustments Refund - due to overpayments Tax Assessor/Collector Fee	\$	245,000.00 149.10 36.39 35.20 7.25 3,078.60
TOTAL DISB	URSEMENTS		\$	248,306.54
Remaining	Cash Balance		\$_	80,236.61

Wells Fargo Bank, N.A.

### HISTORICAL COLLECTIONS DATA

Year	Collections Month Of 1/2021	Adjustments To Collections 1/2021	Total Tax Collections at 1/31/2021	Total Taxes Receivable at 1/31/2021	Collection Percentage
2019 2019 2018 2017 2016 20114 20112 20109 20008 20000 20000 20000 20000 20009 20009 1999 199	307,041.48	220.69-	555,513.20 560,578.34 531,064.49 566,383.86 567,721.69 577,186.33 596,268.19 592,701.33 698,937.26 987,519.33 1,454,093.59 1,522,906.66 1,474,164.14 1,439,191.03 1,280,418.91 1,774,756.21 2,007,456.15 1,898,821.26 1,765,848.46 1,765,849.94 1,606,559.30 1,508,261.67 1,418,394.68 1,439,047.38 1,404,559.60 1,351,231.35 1,272,691.77 1,190,627.58 1,118,809.31 1,064,724.10 1,010,235.99 1,038,281.57 1,084,280.96 1,038,281.57 1,084,794.90 1,157,367.54 1,158,289.16 970,629.19	26,052.71 4,282.56 1,498.64 978.51 950.73 610.79 475.18 416.36 566.48 862.60 812.42 794.53 618.28 164.64 786.24 170.52 176.40 191.10 199.86 211.83 219.32 223.73 214.91 212.39 211.63	95.520 99.242 99.719 99.828 99.833 99.894 99.930 99.944 99.947 99.947 99.957 99.957 99.952 99.959 99.988 99
	(Percentage o	f collections same	period last year	94.755 )	

### HISTORICAL TAX DATA

Year	Taxable Value	SR/CR	Tax Rate	Adjustments	Reserve for Uncollectibles	Adjusted Levy
2020	660,870,531	05 / 05	.088000	89,232.28		581,565.91
2019	627,623,377	16 / 16	.090000	74,071.65	0.04	564,860.90
2018	591,740,243	25 / 25	.090000	36,193.47	3.24	532,563.13
2017	601,656,888	36 / 36	.094300	21,464.44		567,362.37
2016 2015	591,750,572 564,467,611	49 / 49 45 / 45	.096100 .102400	23,871.57 50,466.59	217.60	568,672.42 577,797.12
2014	523,571,842	$\frac{43}{51}$	.114000	68,403.31	128.55	596,743.37
2013	474,682,503	63 / 63	.125000	44,328.86	236.02	593,118.29
2012	451,286,318	56 / 56	.155000	40,300.52	166.29	699,327.62
2011	449,659,888	78 / 78	.220000	131,465.45	1,166.21	988,085.81
2010	434,510,941	01/56	.335000	114,475.12	655.83	1,454,956.19
2009	454,980,097	01/51	.335000	132,656.05	464.49	1,523,719.08
2008	440,463,925	02 / 67	.335000	165,583.65	595.67	1,474,958.67
2007	411,626,399	01/10	.350000	137,381.75	882.02	1,439,810.98
2006	366,374,335	01/82	.350000	186,042.05	1,273.32	1,281,037.50
2005	386,345,294	01 / 73	.460000	149,733.52	1,744.16	1,775,444.49
2004	358,713,310	01/39	.560000	196,911.56	1,173.77	2,007,620.79
2003	339,570,610	04/35	.560000	257,924.17	1,987.94	1,899,607.50
2002	304,739,010	07/35	.580000	238,424.45	1,467.17	1,766,018.98
2001 2000	284,211,440	16/39	.600000	137,823.36	2,202.30	1,703,066.34
1999	247,644,090 223,008,520	15 / 40 11 / 34	.650000 .677500	137,047.67 157,458.98	2,936.99 2,457.95	1,606,750.40
1998	223,008,520 206,110,430	32 / 32	.690000	111,247.62	3,564.55	1,508,460.86 1,418,597.54
1997	199,883,920	00/00	.720520	68,339.32	944.39	1,439,259.21
1996	188,360,160	00 / 00	.746000	99,171.01	387.62	1,404,778.92
1995	177,642,980	00/00	.761000	66,551.99	408.58	1,351,455.08
1994	174,220,060	00 7 00	.731000	18,255.63	634.49	1,272,906.68
1993	165,026,400	00 / 00	.722400	1,074.65	1,261.79	1,190,839.97
1992	155,553,340	00 / 00	.720000	197.21	962.10	1,119,020.99
1991	157,621,010	00 / 00	.679000	199.63	1,608.93	1,064,923.73
1990	155,659,125	00 / 00	.650000		1,547.84	1,010,235.99
1989	159,958,894	16/16	.650000	498.61-	952.63	1,038,281.57
1988	155,029,730	18 / 18	.700000	620.55-	306.60	1,084,280.96
1987	155,113,920	00 / 00	.700000	953.33-	49.21	1,084,794.90
1986	165,338,220	00 / 00	.700000			1,157,367.54
1985 1984	165,469,880	00 / 00	.700000			1,158,289.16
1984	138,661,313	00 / 00	.700000			970,629.19

### TAX RATE COMPONENTS

Debt Service	Debt Service	Maintenance	Maintenance
Year Rate	Levy	Rate	Levy
Year         Rate           2020         2019           2018         2017           2016         .009600           2015         .015900           2014         .027500           2013         .030000           2011         .125000           2010         .240000           2009         .240000           2007         .250000           2005         .360000           2004         .400000           2002         .400000           2003         .400000           2001         .510000           2002         .400000           2001         .510000           1999         .637500           1998         .650000           1997         .680000           1998         .650000           1999         .727000           1993         .690000           1993         .690000           1999         .620000           1989         .620000           1989         .620000           1989         .620000           1988         .670000           1988         .670000 <tr< td=""><td>54,750.75 56,808.04 89,716.52 143,951.27 142,348.39 270,707.48 561,412.37 1,042,356.66 1,091,619.62 1,056,686.79 1,028,436.39 915,026.77 1,389,478.30 1,434,014.82 1,356,862.47 1,217,944.17 1,447,606.39 1,507,873.39 1,419,400.43 1,336,360.02 1,358,319.30 1,336,360.02 1,358,319.30 1,213,701.75 1,137,430.20 1,072,395.08 1,017,872.63 963,609.76 990,360.93 1,037,811.82 1,038,303.74 1,107,766.12</td><td>Rate  .088000 .090000 .090000 .085200 .086500 .086500 .095000 .095000 .095000 .095000 .100000 .100000 .100000 .160000 .160000 .160000 .160000 .040000 .040000 .040000 .040520 .036000 .034000</td><td>581,565.91 564,860.90 532,563.13 512,6611.62 511,864.38 488,080.60 452,769.90 428,673.44 426,673.44 426,673.44 412,099.46 432,099.46 418,374.59 366,901.73 385,459.95 548,774.81 255,459.95 548,774.81 255,459.91 67,780.98 60,237.52 80,790.98 60,237.52 80,790.98 60,237.52 80,790.98 60,2037.52 80,790.98 60,2037.52 80,790.98 60,2037.52 80,790.98 60,2037.52</td></tr<>	54,750.75 56,808.04 89,716.52 143,951.27 142,348.39 270,707.48 561,412.37 1,042,356.66 1,091,619.62 1,056,686.79 1,028,436.39 915,026.77 1,389,478.30 1,434,014.82 1,356,862.47 1,217,944.17 1,447,606.39 1,507,873.39 1,419,400.43 1,336,360.02 1,358,319.30 1,336,360.02 1,358,319.30 1,213,701.75 1,137,430.20 1,072,395.08 1,017,872.63 963,609.76 990,360.93 1,037,811.82 1,038,303.74 1,107,766.12	Rate  .088000 .090000 .090000 .085200 .086500 .086500 .095000 .095000 .095000 .095000 .100000 .100000 .100000 .160000 .160000 .160000 .160000 .040000 .040000 .040000 .040520 .036000 .034000	581,565.91 564,860.90 532,563.13 512,6611.62 511,864.38 488,080.60 452,769.90 428,673.44 426,673.44 426,673.44 412,099.46 432,099.46 418,374.59 366,901.73 385,459.95 548,774.81 255,459.95 548,774.81 255,459.91 67,780.98 60,237.52 80,790.98 60,237.52 80,790.98 60,237.52 80,790.98 60,2037.52 80,790.98 60,2037.52 80,790.98 60,2037.52 80,790.98 60,2037.52

### Notes:

\$ 220.69 - REPORTED AS TAXES COLLECTED ON PREVIOUS REPORTS.
TRANSFERRED TO REFUND OF ADJUSTMENTS DUE TO CAD
C/R #5. 2020 MULTIPLE ACCOUNTS
2020 220.69 TAX
2020 1.73 RENDITION REFUND TO BE ISSUED UPON
TAXPAYER REQUEST. 9900-217-0173

Tax Exemptions:	2020	2019	2018
Homestead	.200	.200	.200
Over 65	40,000	40,000	40,000
Disabled	100,000	100,000	40,000

### Last Bond Premium Paid:

Payee	Date of Check	Amount
McDonald & Wessendorff	12/17/2020	400.00
01/24/2021 - 01/24/2022	·	

Adjustment Summary:	2020	
10/2020	/ CORR 001	41,849.28
11/2020	/ CORR 003	37,288.73
12/2020	/ CORR 004	6,068.60
1/2021	/ CORR 005	4,025.67
TOTAL		89,232.28

### HARRIS COUNTY M.U.D. #132 Homestead Payment Plans

Account no.	Tax <u>Year</u>	Last Payment <u>Amount</u>	Last Payment <u>Date</u>	Balance <u>Due</u>
*Total Count 0				
(I) - BLI Contract	(A)	- Delinquent	Attorney	Contract

### Standard Payment Plans

			Last	Last	
		Tax	Payment	Payment	Balance
<u>Accou</u>	<u>nt no.</u>	<u>Year</u>	<u>Amount</u>	<u>Date</u>	<u>Due</u>
*Total	Count 0				

Summary for Cash Report of February 18, 2021

	Debt Service Fund	Capital Projects Fund	General Operating Fund
PREVIOUS CASH BALANCE CASH RECEIPTS		0.00	171,793.79 331,763.24
INTEREST		0.00	71.76
TRANSFERS		0.00	0.00
DISBURSEMENTS	0.00	0.00	(143,867.69)
ENDING CASH BALANCE	0.00	0.00	359,761.10
PREVIOUS INVESTMENTS	0.00	0.00	8,287,418.55
DEPOSITS	0.00	0.00	190,000.00
INTEREST	0.00	0.00	1,318.21
TRANSFERS	0.00	0.00	0.00
ENDING INVESTMENTS	0.00	0.00	8,478,736.76
CURRENT BALANCE	0.00	0.00	8,838,497.86
	Customer Deposits		203,800.24
	Operating Reserve		2,000,000.00
	Capital Projects Reserve	€	4,500,000.00
	Debt Service Reserve	:	0.00
	Net Funds Available	•	2,134,697.62



# Myrtle Cruz, Inc.

 $3401\ Louisiana\ St,\ STE\ 400\ . Houston,\ Tx\ 77002-9552\ .\ (713)759-1368\ .\ fax\ 759-1264\ .\ email\ first\_last@mcruz.com$ 

### HARRIS CO. MUD # 132

Cash Report for Meeting of February 18th, 2021

GENERAL OPERATING FUND (1620P) :	BBVA	BANK	XXX3314	<u>(:</u>
----------------------------------	------	------	---------	-----------

Previous cash balance, January 21st, 2021	
Dlus: 2161: customer meter deposits.	171,793.79
less: 12/28/20 dep corr   less: 01/15 dep ret   less: 01/15 service charge   less: 01/15 service charge   less: 01/28 dep ret   le	2,424.02 68,109.25 5,158.73 71.76 141,481.17 682.41 9,325.88 3,872.45
less checks completed at or after last meeting: 10997 West Harris County Regional Water Authority; holding	331,835.00
10997 West Harris County Regional Water Authority; holding	0.08 456.00 18.00 151.70
less checks to be presented at this meeting:  11000 Tim Stine; 01/21 director fees/expenses	0.00 0.00 0.00
less checks to be presented at this meeting:  11000 Tim Stine; 01/21 director fees/expenses	503,003.01
6310 regular meeting 150.00 6514 payroll taxes 22.95- 6310 01/12 mtg hoa/engg 150.00  11002 Jerrel Holder; 01/21 director fees/expenses	277.05
11002 Jerrel Holder; 01/21 director fees/expenses	277.05
11003 Michael Whitaker; 01/21 director fees/expenses	138.53
6310 director fees 130.00 6514 payroll taxes 11.47-  11005 Norton Rose Fulbright US LLP; 9495256023/9495256013 thr01/31 6320 legal fees 4,663.46 6320 FM1960 condemnation 420.00  11006 Myrtle Cruz, Inc.; Jan 2021 bookkeeping/exp	138.53
11005 Norton Rose Fulbright US LLP; 9495256023/9495256013 thr01/31 6320 legal fees 6320 FM1960 condemnation 420.00  11006 Myrtle Cruz, Inc.; Jan 2021 bookkeeping/exp 6333 bookkeeping fees 6340 office expenses 1,935.00 6340 office expenses 280.46  11007 Inframark LLC; 60459 Oper. Jan 2021	138.53
11006 Myrtle Cruz, Inc.; Jan 2021 bookkeeping/exp	5,083.46
11007 Inframark LLC; 60459 Oper. Jan 2021	2,215.46
6340 office expenses 3,607.29 6332 WT plants 1,500.00 6332 Lift stations 750.00	14,159.79
11008 Inframark LLC; 1132086 billing operations	56,019.42

### HARRIS CO. MUD # 132

HARRIS CO. MOD # 132	
Cash Report for Meeting of February 18th, 2021 Page: 2	
6235 r&m-lift station1 13,872.93 6235 r&m-lift stations 352.74 6235 r&m - sewer 13,017.67 6135 r&m - water 18,933.92 6135 r&m - water plant 5,644.47 6275 inspections 435.00 6342 chemicals WP 3,267.83 6324 laboratory fees 346.50 6332 administrative 148.36	27 224 52
11009 Atascocita Joint Operations Board; Feb Sch & C	
11010 BGE Inc; 1210079/87/89/91/94/12201141	
11011 Stuckey's LLC; 1nv 2299/2341/2298	9,138.00
11012 Tammy Yarbrough; dep ref	46.11
11013 Mary Lynn Koenig; dep ref	9.00
1150 less final bill 28.89-  11013 Mary Lynn Koenig; dep ref	19.00
11015 Virginia Snowden; dep ref	5.55
11015 Virginia Snowden; dep ref	19.00
11017 TCEQ; ann rev/reg.assmnt, Acct#P0038 FY21	
previous cash balance 171,793.79 01/05-01/29 13 receipts 331,835.00 21 current checks < 143,241.91 > 625.78 >	250 761 10
ending cash balance	359,761.10
TIME DEPOSIT INVESTMENTS:  Spirit of Texas; 2/20/20 due 2/20/2021 @1.80  Veritex Bank; 2/20/2020 due 2/20/2021 @1.80%  Wallis State Bank; 3/8/20 due 3/8/21 @1.1%  Texan Bank; 7/8/20 due 7/8/21 @ .65%  Independent Bank; 1/6/2021 due 1/6/2022 @ .35%  Austin Capital Bank; 1/6/2021 due 1/6/2022 @ .30%  Allegiance Bank; 1/08/21 due 1/08/22 @.25%  previous balance 245,454.41  interest earned 612.58	240,000.00 240,000.00 246,824.57 240,000.00 240,000.00 240,000.00 246,066.99

### HARRIS CO. MUD # 132

Cash Report for Meeting of February 18th, 2021 Page: 3

GENERAL OPERATING FUNDS AVAILABLE February 18th, 2021

DEMAND DEPOSIT INVESTMENTS:  BBVA Bank; MMS xxxxx048 previous balan 01/20 tax tran Logic (Texstar); xxxxxx previous balan 01/31 interest	nce nsfer (2001 nce	227,527.66 190,000.00 6,367,611.91 705.63		417,527.66 6,368,317.54
·	investments deposits interest investments	190	7,418.55 0,000.00 ,318.21	8,478,736.76

\$8,838,497.86

Operating Budget for Fiscal Year Ending 5/31/2021 Comparison as of 2/18/2021 Recap of Revenues and Expenditures

February 18, 2021 report

January 2021

	Jai	nuary 2021				8 months	
	Cur	rent Period	1	Annual	Fiscal	Year-to-Date	
			Variance		Actual	Budget	Variance
REVENUES	Actual	Budget	Variance	Budget	Actual	Dudget	variance
Operating Revenue	515,627.88	432,500	83,128	4,320,000	3,078,800.76	2,822,500	256,301
Water Revenue	49,786.99	50,000	(213)	700,000	456,436.91	505,000	(48,563)
Sewer Revenue	51,083.45	55,000	(3,917)	650,000	419,928.26	440,000	(20,072)
Surface Water Conversion	68,109.25	65,000	3,109	990,000	712,519.24	733,500	(20,981)
Shared LS(#1)	10,008.29	6,500	3,508	78,000	58,167.60	52,000	6,168
Penalty & Interest	5,158.73	5,000	159	40,000	31,415.57	20,000	11,416
Maintenance Taxes	190,000.00	145,000	45,000	545,000	230,000.00	200,000	30,000
Strategic Partnership Rev	141,481.17	106,000	35,481	1,317,000	1,170,333.18	872,000	298,333
Miscellaneous	0.00	0	0	0	0.00	0	0
Non-Operating Revenue	4,683.99	8,500	(3,816)	111,000	128,151.05	77,000	51,151
Taps & Inspections	3,294.02	2,500	794	30,000	87,405.09	20,000	67,405
Interest Income	1,389.97	6,000	(4,610)	81,000	40,745.96	57,000	(16,254)
Miscellaneous	0.00	0	0	0	0.00	0	0
TOTAL REVENUES	520,311.87	441,000	79,312	4,431,000	3,206,951.81	2,899,500	307,452
	Cur	rent Period		Annual	Fiscal	Year-to-Date	
EXPENDITURES	Actual	Budget	Variance	Budget	Actual	Budget	Variance
EXPENDITORES	7101001	Daaget	variation	Duagot	7101001	<u> </u>	
Operating	136,677.23	529,239	392,562	3,302,949	2,107,351.91	4,051,459	170,237
District Management	969.69	4,810	3,840	62,551	45,062.64	51,707	6,644
District Consultants	29,877.75	27,505	(2,373)	347,560	252,925.79	237,540	(15,386)
District Operations	105,829.79	224,424	118,594	2,892,838	1,809,363.48	1,988,342	178,979
Non-Operating	6,484.02	272,500	266,016	3,245,814	1,482,985.44	1,773,870	290,885
TOTAL EXPENDITURES	143,161.25	529,239	386,078	6,548,763	3,590,337.35	4,051,459	461,122
SURPLUS OR (DEFICIT)	377,150.62	(88,239)	465,390	(2,117,763)	(383,385.54)	(1,151,959)	768,573
Net Operating Income	378,950.65	(96,739)	475,690	1,017,051	971,448.85	(1,228,959)	426,538
Net Non-Operating Income	(1,800.03)	(264,000)	262,200	(3,134,814)	(1,354,834.39)	(1,696,870)	342,036
		0	indicates an unfa	worable variance			
Beginning Balance	8,459,212.34				9,207,047.20		
Net Surplus or (Deficit)	377,150.62				(383,385.54)		
Deposits Received	2,489.90				21,631.20		
Deposits Refunded	(355.00)				(6,795.00)		
Annual Escheat Funds	0.00				0.00		
Correct fees/exp to 2020	0.00				0.00		
Ending Balance	8,838,497.86			-	8,838,497.86		
Ending Balanco	0,000,107.00				-,,		
Cash Report Balance	8,838,497.86						
Customer Deposits	203,800.24				0.00		
Operating Reserve	2,000,000.00						
Capital Projects Reserve	4,500,000.00						
Debt Service Reserve	0.00						
Net Funds Available	2,134,697.62						

Operating Budget for Fiscal Year Ending 5/31/2021 Comparison as of 2/18/2021 Breakout of Expenditures

						8 months	
		rrent Period		Annual			Year-to-Date
	Actual	Budget	Variance	Budget	Actual	Budget	Variance
EXPENDITURES	000.00	4,810.00	2 9 4 0	62,551	45,062.64	51,707	6,644
DISTRICT MANAGEMENT	969.69 1,050.00	2,550.00	3,840 1,500	17,250	8,400.00	11,700	3,300
Director Fees Payroll Tax	-80.31	-240.00	(160)	1,621	321.29	677	356
Election Expense	0.00	0.00	0	0	0.00	0	0
Travel Expenses/Registration	0.00	2,500.00	2,500	8,000	-1.65	3,650	3,652
Membership Dues	0.00	0.00	0	680	675.00	680	5
Insurance & Bonds	0.00	0.00	0	35,000	35,668.00	35,000	(668)
DISTRICT CONSULTANTS	29,877.75	27,505.00	(2,373)	347,560	252,925.79	237,540	(15,386)
Legal Fees	4,663.46	7,070.00	2,407	84,840	37,470.76	56,560	19,089
Auditing Fees	0.00	0.00	0	17,500	17,000.00	17,500	500
Engineering - General	12,726.79	7,000.00	(5,727)	84,000 0	91,431.48 0.00	56,000 0	(35,431) 0
Financial Advisor Fees	0.00 1,935.00	0.00 1,935.00	0	23,220	15,480.00	15,480	0
Accounting Fees Operator	10,552.50	11,500.00	948	138,000	91,543.55	92,000.00	456
Operator Fees - General	10,552.50	11,500.00	948	138,000	91,543.55	92,000	456
Operator Fees - Special	0.00	0.00	0	0	0.00	0	0
DISTRICT OPERATIONS	105,829.79	224,424.00	118,594	2,892,838	1,809,363.48	1,988,342	178,979
Repairs and Maintenance	51,821.73	80,000.00	28,178	960,000	442,025.93	640,000	197,974
R&M - Water Plant	5,644.47	15,000.00	9,356	180,000	50,470.61	120,000	69,529
R&M - Water Distribution	18,933.92	25,000.00	6,066	300,000	221,473.72	200,000	(21,474)
R&M - Sanitary Wastewater Collection	27,243.34	30,000.00	2,757	360,000	170,081.60	240,000	69,918
R&M - Storm Water Collection General	0.00	10,000.00	10,000	120,000	0.00	80,000	80,000
R&M - General	0.00	0.00	0	0	0.00	0	0
Atascocita Central Plant	37,201.62	37,324.00	122	462,888	314,477.90	313,592	(886
Purchased Sewer Service "B"	19,692.04	19,679.00	(13)	236,148	157,536.32 139,443.99	157,432 141,160	(104
Purchased Sewer Service "C"	17,509.58 0.00	17,645.00 0.00	135 0	211,740 15,000	17,497.59	15,000	1,716 (2,498
Major Repairs / Adjustments Shared Lift Stations LS 3,4	0.00	1,500.00	1,500	18,000	25,414.88	12,000	(13,415
Bulk Water Purchased (HC153)	0.00	0.00	0	0	0.00	0	0
Laboratory Fees	346.50	400,00	54	4,800	5,423.60	3,200	(2,224
Chemicals	3,267.83	3,000.00	(268)	36,000	26,489.23	24,000	(2,489
Permits & Assessments	0.00	6,400.00	6,400	13,400	7,308.35	13,400	6,092
WHCRWA	0.00	78,000.00	78,000	1,163,000	837,830.40	824,000	(13,830
Utilities	0.00	6,800.00	6,800	101,000	69,310.20	69,400	90
Office Expense, Postage	4,054.11	4,500.00	446	54,000	34,048.55	36,000	1,95
District Communications	0.00	0.00 6,500.00	0	1,750 78,000	-228.00 47,262,44	750 52,000	978
Drainage Channel Maintenenace(Stuckey) Miscellaneous	9,138.00 0.00	0.00	(2,638) 0	78,000	0.00	0.000	4,738 0
NOV OPERATING	0.404.00	272,500	* 0 < *	3,245,814	1,482,985	1,773,870	290,88
NON-OPERATING  Cost of Taps and Inspections	<b>6,484.02</b> 435.00	1,500.00	1,065 1,065	19,000	31,193.56	13,000	(18,19-
Major Projects	0.00	230,000.00	0	2,764,214	1,113,191.60	1,442,270	(104,92
132-151 Interconnects	0.00	0.00	0	0	1,682.75	0	(1,68.
WP#2 West Discharge Line	0.00	0.00	0	0	0.00	0	
WP#2 HPT Addition	0.00	0.00	0	0	24,260.00	0	(24,26
Waterline Replacement Ph. 1	0.00	0.00	0	160,000	238,981.25	160,000	(78,98
Waterline Replacement Ph. 2	0.00	150,000.00	150,000	1,150,000	0.00	150,000	150,000
Lift Station Nos. 2 & 3 Rehab	0.00	20,000.00	20,000	320,000	0.00	320,000	320,000
WP#2 Partial Replat	0.00	0.00	0	472 270	0.00	222 270	(140.53)
FM 1960 Utility Relocation	0.00 0.00	60,000.00 0.00	60,000 0	472,270 661,944	392,796.00 455,471.60	232,270 580,000	(160,52) 124,52
Smart Meters Engineering on Major Projects	6,049.02	41,000.00	34,371	462,600	338,600.28	318,600	(20,00
132-151 Interconnects	0.00	0.00	0	0	0.00	0	(4-)
WP#2 West Discharge Line	0.00	0.00	0	0	0.00	0	
WP#2 HPT Addition	0.00	0.00	0	0	5,186.42	0	(5,18
Waterline Replacement Ph. 1	0.00	0.00	0	30,000	33,873.26	30,000	(3,87
Waterline Replacement Ph. 2	2,300.00	10,000.00	7,700	179,000	88,552.21	139,000	50,44
Lift Station Nos. 2 & 3 Rehab	1,440.00	5,000.00	3,560	58,600	29,388.51	58,600	29,21
WP#2 Partial Replat	0.00	0.00	0	3,000	3,002.40	3,000	(
	1,889.02	25,000.00	23,111	180,000	51,866.60	80,000	28,13
FM 1960 Utility Relocation		•		12 000	126 730 22	ያ በበባ	
FM 1960 Utility Relocation Legal-FM 1960 Utility Reloc	420.00	1,000.00	0	12,000	126,730.88 3,590,337.35	8,000 <b>4,051,459</b>	(

HARRIS COUNTY M.U.D. # 132
Total Actuals for year end 5/31/2021
Recap of Revenues and Expenditures

Net Funds Available	Debt Service Reserve	Capital Projects Reserve	Operating Reserve	Customer Deposits On File	Cash Report Balance		Ending Cash Report Balance	FM 1960 Utility Relocation Escrow	Correct fees/exp to 2020	Annual Escheat Funds	Deposits recipitates	Denosits Refunded	Deposits Received	SURPLUS OR (DEFICIT)	Beginning Balance		TOTAL EXPENDITURES	TOTAL REVENUES		Miscellaneous	Interest Income	Tans & Inspections	Non-Operating Revenue	Miscellaneous	Strategic Partnership Rev	Maintenance Laxes	relially & litterest	Donalty 9 Interest	Shared I iff Station (#1)	Surface Water Conversion	Sewer Revenue	Water Revenue	Operating Revenue		REVENUES	
2,309,501	0	4,500,000	2,000,000	190,083	8,999,584		8 999 584	•	0	c		-638	1,871	(208,696)	9,207,047		587,411	378,715		0.00;	15 087	2.263	18.250	0	147,691	· c	, (	90	14 068	87,420	53,004	58,183	360,465	June	Actuals	
2,064,941	0	4,500,000	2,000,000	190,083	8,755,024		8 755 024	0	0	_	į	420	1,025	(245,165)	8,999,584		572,703	327,538		0	2 523 02	2.450	4.973	0	122,006		<b>.</b>	) )	4.377	87,707	51,287	57,188	322,565	July	Actuals	•
2,051,321	0	4,500,000	2,000,000	190,083	8,741,404	;	8.741.404	0	0	c		-1.015	1,520	(14,125)	8,755,024		411,829	397,705		0	16 102	2.554	18.656	0	148,030		.,00.	1 097	15.279	103,948	54,573	56,122	379,049	August S	Actuals	
2,323,979	0	4,500,000	2,000,000	190,083	9,014,062		9.014.062	0	0	c	<b>&gt;</b>	-866	1,350	272,174	8,741,404		197,184	469,358		0	80	10.147	10,227	c	169,938		: :	4 947	1.312	99,127	54,014	129,793	459,131	September	Actuals	
1,655,271	0	4,500,000	2,000,000	190,083	8,345,354	,	8.345.354	0	0	c	<b>5</b>	-770	7,841	(675,780)	9,014,062		1,044,267	368,488		0	69	69,735	69,805	c	138,251			6.414	11,065	91,835	52,774	(1,656)	298,683	October	Actuals	
1,681,762	0	4,500,000	2,000,000	190,083	8,371,845		8,371,845	0	0		>	-1,090	2,505	25,076	8,345,354		324,283	349,359		0	3.625	2,549	6,174	c	130,080		) )	6.456	0	92,539	52,141	53,350	343,185	November	Actuals	
1,769,129	0	4,500,000	2,000,000	190,083	8,459,212		8,459,212	0	0		· •	-1,641	3,029	85,980	8,3/1,845		309,498	393,470	205 478	0	970	(5,588)	4,618	c	104,239	2000	40 000	7.244	2,058	81,833	52,292	52,430	400,096	December	Actuals	> - L
2,134,698	0	4,500,000	2,000,000	203,800	8,838,498		8,838,498	0	c		<b>-</b>	-355	2,490	377,151	8,459,212		143,161	210,012	5000	0	1,390	3,294	4,684	c	- 04,140	1111101	190,000	5.159	10,008	68,109	51,083	49,787	515,628	January	Actuals	11:31
2,148,415	0	4,500,000	2,000,000	190,083	8,838,498		8,838,498	0	c		<b>-</b>	0	0	c	8,838,498		0	c	>	0	0	0	0	c	<b>o</b> c	> 0	0	0	0	0	0	C	0	February	Actuals	٠ ما ما ما م
2,148,415	0	4,500,000	2,000,000	190,083	8,838,498		8,838,498	0	0	<b>,</b> (	3	0	0	, c	0,030,490		0	c	<b>D</b>	0	0	0	0	c	> 0	<b>5</b> (	0	0	0	0	C		0	March	Actuals	> > t = > 10
2,148,415	0	4,500,000	2,000,000	190,083	8,838,498		8,838,498	0		<b>5</b> (	0	0	0	, c	0,000,490		0	c	>	0	0	0	0	c	<b>&gt;</b> (	<b>.</b>	0	0	0	C		) C	0	April	Actuals	^ ctslc
2,148,415	0	4,500,000	2,000,000	190,083	8,838,498		8,838,498	0	· c	<b>5</b> '	0	0		, •	0,000,000	0000	0	c	<b>&gt;</b>	0	0	0	0	c	<b>&gt;</b> (	>	0	0	0		0	) c		May	Orecasi	Corposet
2,148,415	0	4,500,000	2,000,000	190,083	8,838,498		8,838,498	0	, c	>	0	-6,795	21,631	(303,300)	(302 30E)	0 207 047	3,590,337	0,00,001	3 206 952	7-0	40,746	87,405	128,151	Ć	0	1 170 333	230,000	31,416	58,168	61,517	421,169	400,190	3,078,801	Actuals		Total

WP#2 Partial Replat FM 1960 Utility Relocation Smart Meters Engineering on Major Repairs 132-151 Interconnects WP#2 West Discharge Line WP#2 HPT Addition Waterline Replacement Ph. 1 Waterline Replacement Ph. 2 Lift Station Nos. 2 & 3 Rehab WP#2 Partial Replat FM 1960 Utility Relocation Legal-FM 1960 Utility Reloc	NON-OPERATING Cost of Taps and Inspections Major Repairs 132-151 Interconnects VP#2 West Discharge Line WP#2 HPT Addition Waterline Replacement Ph. 1 Waterline Replacement Ph. 2 Lift Station Nos. 2 & 3 Rehab	Repairs and Maintenance R&M - Water Plant R&M - Water Distribution R&M - Storm Water Collection R&M - Storm Water Collection R&M - General Atascocita Central Plant Purchased Sewer Service "C" Major Repairs / Adjustments Shared Lift Stations Operations Bulk Water Purchased Laboratory Fees Chemicals Permits & Assessments WHCRWA Utilities Office Expense, Postage District Communications Drainage Channel Maintenenace Miscellaneous*	EXPENDITURES  DISTRICT MANAGEMENT  Director Fees  Payroll Tax  Election Expenses  Travel Expenses/Registration  Membership Dues  Insurance & Bonds  DISTRICT CONSULTANTS  Legal Fees  Auditing Fees  Engineering Fees  Financial Advisor Fees  Accounting Fees  Operator  Operator Fees - General  Operator Fees - Special
134,929 85,905 0 1,691 11,379 48,710 0 1,966 4,020 18,140	319,419 1,772 231,742 1,683 0 0 95,131 0 0 95,131	238,364 78,600 5,963 33,650 38,987 0 0 36,459 19,692 16,767 0 0 0 441 0 0 97,952 97,952 9,975 4,063 4,063 11,701 0 0	Actuals June 1,074 1,350 (131) 0 (145) 0 (145) 0 0 11,097 11,059 11,659
0 19,615 182,317 86,302 0 0 1,237 6,165 6,475 6,720 1,037 22,809 41,860 572,703	321,954 300 235,352 0 0 0 33,420 0	207,028 32,221 3,624 23,407 5,190 0 0 37,442 19,692 17,750 0 1,369 0 1,369 6,242 0 112,486 6,242 10,401 4,438 0 0 2,063	Actuals July 918 918 1,200 (92) 0 (190) 0 0 42,803 5,062 14,000 10,604 0 1,935 11,202 11,202
0 66,048 40,241 0 1,134 4,812 16,617 8,730 0 3,783 5,165	132,236 91,995 0 0 0 24,260 1,687 0 0	253,406 62,800 4,926 23,825 34,049 0 0 37,102 19,692 17,410 0 3,130 0 3,130 0 128,205 9,970 5,245	Actuals August 831 900 (69) 0 0 0 0 7,731 1,935 12,016 112,016
15,336 34,840 0 1,124 4,576 6,475 0 0 6,205 16,460	51,658 1,483 15,336 0 0 0 0	110,370 48,492 6,202 24,693 17,597 0 37,102 19,692 17,410 0 11,611 0 2,600 2,203 0 0 2,203 0 3,424 4,937 0	Actuals September 1,706 1,050 476 0 180 0 0 180 0 0 14,326 6,051 14,326 11,138 11,138
0 373,181 38,669 57,576 0 0 0 3,346 0 7,656 0 0,5,098 41,477	494,690 25,265 411,850 0 0 0	479,281 54,858 6,794 35,765 12,299 12,099 19,692 17,551 17,498 4,302 0 441 19,632 17,633 0 331,843 21,094 4,3183 0 7,683	Actuals OACTUAL 36,791 1,050 (80) 0 153 0 35,668 33,505 6,141 0 12,438 0 1,935 12,992 12,992
0 16,701 21,409 21,409 0 0 3,596 6,475 3,529 0 5,516 2,294 324,283	147,004 150 125,445 0 0 108,744 0	146,518 74,098 11,544 44,057 18,497 19,692 17,337 0 5,002 441 4,325 7,308 0 9,079 3,684 0 5,551	Actuals November 1,506 900 (69) 0 675 0 29,255 4,007 12,273 0 12,273 11,040 11,040
0 1,473 6,278 6,278 0 0 1,500 1,313 0 2,548 916	9,540 1,789 1,473 0 0 0 0 0	268,568 39,135 5,773 17,143 16,220 0 37,400 19,692 17,708 0 0 0 441 110,033 167,344 9,392 4,823 4,823 0 0 0	Actuals December 1,1,267 900 367 0 0 0 0 0 0 1,233 4,007 3,000 10,236 10,945 10,945
6,049 6,049 0 0 0 0 0 1,440 1,440 1,889 420	6,484 435 0 0 0 0	105,830 51,822 5,644 18,934 27,243 37,202 19,692 17,510 0 0 0 3,208 17,510 0 0 0 0 0 0 0 0 0 0 0 0 0	Actuals January 970 1,050 (80) 0 0 0 0 0 12,878 4,663 10,553 10,553
0 0000000000000000000000000000000000000	00000000	000000000000000000000000000000000000000	Actuals February 0 0 0 0 0 0 0 0 0 0 0 0 0 0 0 0 0 0 0
· 0000000000000	00000000	000000000000000000000000000000000000000	Actuals March 0 0 0 0 0 0 0 0 0 0 0 0 0 0 0 0 0 0 0
6 000000000000	00000000	000000000000000000000000000000000000000	Forecast Aprili 0 0 0 0 0 0 0 0 0 0 0 0 0 0 0 0 0 0
0 00000000000	00000000	000000000000000000000000000000000000000	Forecast May 0 0 0 0 0 0 0 0 0 0 0 0 0 0 0 0 0 0 0
0 392,796 455,472 338,600 0 5,186 33,873 88,552 29,389 3,002 51,867 126,731 0 3,590,337	1,482,985 31,194 1,113,192 1,683 0 24,260 238,981 0	1,809,363 442,026 50,471 221,474 170,082 0 0 314,478 157,536 157,536 139,444 17,498 25,415 0 5,424 26,489 7,308 837,880 837,880 837,880 69,310 34,049 -228 47,282	Total Actuals 45,063 8,400 321 0 -2 675 35,568 252,926 37,477 17,000 91,431 0 15,480 91,544 91,544

### HC MUD 132 - City of Houston SPA Revenue

2013-2014	\$1,474,848.66
2014-2015	\$1,371,303.15
2015-2016	\$1,662,643.30
2016-2017	\$1,689,937.27

2017-2018				2019-2020			
Report date	Chck date	SPA date	<u>Amount</u>	Report date	Chck date	SPA date	<u>Amount</u>
7/20/2017	6/8/17	Mar 2017	152,294.51	7/18/2019	6/7/19	Mar 2019	152,017.84
8/17/2017	7/7/17	Apr 2017	123,242.98	8/15/2019	7/15/19	Apr 2019	139,490.52
9/21/2017	8/11/17	May 2017	132,056.36	9/19/2019	8/8/19	May 2019	138,741.56
10/19/2017	9/15/17	June 2017	156,096.53	10/17/2019	9/16/19	June 2019	161,104.01
11/16/2017	10/9/17	July 2017	116,929.97	11/21/2019	10/10/19	July 2019	136,418.68
12/20/2017	11/14/17	Aug 2017	119,006.13	12/19/2019	11/13/19	Aug 2019	133,792.89
1/18/2018	12/12/17	Sept 2017	189,003.42	1/16/2020	12/6/19	Sep 2019	155,461.86
2/15/2018	1/8/18	Oct 2017	148,148.07	2/20/2020	1/13/20	Oct 2019	137,557.60
3/15/2018	1/31/18	Nov 2017	164,394.60	3/19/2020	2/7/20	Nov 2019	149,539.09
4/19/2018	3/9/18	Dec 2017	227,333.88	4/16/2020	3/7/20	Dec 2019	205,115.59
5/17/2018	4/9/18	Jan 2018	131,206.03	5/21/2020	4/14/20	Jan 2020	125,736.55
6/14/2018	5/10/18	Feb 2018	129,615.83	6/18/2020	5/8/20	Feb 2020	113,811.76
	Total		\$1,789,328.31		Total		\$1,748,787.95

2018-2019				2020-20	21			
Report date	Chck date	SPA date	<u>Amount</u>	Report	date	Chck date	SPA date	<u>Amount</u>
7/19/2018	6/7/18	Mar 2018	177,157.32	7/16/2	2020	7/10/20	Mar 2020	147,691.11
8/16/2018	7/6/18	Apr 2018	132,507.43	8/20/2	2020	7/10/20	Apr 2020	122,005.57
9/20/2018	8/14/18	May 2018	144,374.99	9/17/2	2020	8/7/20	May 2020	148,029.99
10/18/2018	9/7/18	Jun 2018	158,981.06	10/15/2	2020	9/10/20	Jun 2020	169,937.67
11/15/2018	10/10/18	Jul 2018	132,991.92	11/19/2	2020	10/14/20	Jul 2020	138,251.12
12/13/2018	11/9/18	Aug 2018	132,986.54	12/17/2	2020	11/6/20	Aug 2020	138,697.72
1/17/2019	12/10/18	Sept 2018	147,739.96	1/21/2	2021	12/7/20	Sept 2020	164,238.83
2/21/2019	1/9/19	Oct 2018	145,314.89	2/18/2	2021	1/8/21	Oct 2020	141,481.17
3/21/2019	2/7/19	Nov 2018	129,390.52					
4/18/2019	3/7/19	Dec 2018	196,350.53					
5/16/2019	4/4/19	Jan 2019	113,547.83					
6/20/2019	5/10/19	Feb 2019	132,871.83					
	Total		\$1,744,214.82			Total		\$1,170,333.18

Total Collected \$12,651,396.64



Water District Bookkeeping

12/29/2020

Billing NOVEMBER 2020

### HARRIS COUNTY MUNICIPAL UTILITY DISTRICT # 132

### PRORATA SHARE OF COSTS FOR 8411 FM 1960 E LIFT STATION #1

Billing for invoices p	aid through cash reports for:	HC #132	HC #151	HC #153	Total	
NOVEMBER 2020			· · · · · · · · · · · · · · · · · · ·			1
End of Fiscal Year 5	/31/21	2,058	380	1,292	3,729	Connections
		55.18%	10.18%	34.64%	100.00%	
	UTILITIES					CK#
7/22-8/20 correction	Hudson Energy @8411 FM1960E	-566.73	-104.55	-355.77	-1,027.06	10851
10/20-11/18/20	Hudson Energy @8411 FM1960E	1,065.22	196.52	668.71	1,930.45	10950
10/20-11/19/20	CenterPoint @8411 FM1960E 6989363-4	12.12	2.24	7.61	21.96	10949
	CenterPoint @8411 FM1960E 6989363-4	0.00	0.00	0.00	0.00	
	<u>OPERATIONS</u>					
11/1-11/30/20	Repairs and Maintenance LS1/ST	2,304.75	425.20	1,446.84	4,176.79	10960
11/19/2020	Mowing LS1 Stuckeys inv	158.44	29.23	99.47	287.14	10967
10/23/2020	Mowing LS1 Stuckeys inv	158.44	29.23	99.47	287.14	10967
	CURRENT BALANCE DUE	3,698.98	682.41	2,322.09	6,703.48	<u>-</u>
	PRIOR BALANCE DUE	0.00	0.00	0.00		
	TOTAL BALANCE DUE		682.41	2,322.09		
			pd	pd		

Please make your check payable to: Harris County MUD #132 c/o Myrtle Cruz, Inc 3401 Louisiana Street Ste 400 Houston, TX 77002-9552

If you have any questions, please don't hesitate to call or email: Karrie Kay, bookkeeper for the district 713-759-1368 x125 <a href="mailto:kay@mcruz.com">kay@mcruz.com</a>

HC MUD 132
TexStar Logic Rate Sheet

			CACIAI LOGIO INC	10 011000		
LOGIC.ORG	Data	Not Appet Value	Danasita	Withdrawals	Account Balance	Market Balance
Report date	<u>Rate</u>	Net.Asset.Value.	<u>Deposits</u>			
2016 AVG/Total	0.6951	1.000280	\$2,157,027.62	-\$377,981.89	\$1,779,045.73	\$1,779,492.27
2017 AVG/Total	1.1643	1.020593	\$1,544,156.21	\$0.00	\$3,323,201.94	\$3,908,750.12
2018 AVG/Total	2.0575	1.275583	\$2,303,394.52	\$0.00	\$5,626,596.46	\$7,314,575.40
2019 AVG/Total	2.3387	1.150061	\$1,149,687.06	\$1,546,381.64	\$8,322,665.16	\$8,323,214.46
Current Year						
1/31/2020	1.7978	1.000174	\$25,247,89	-\$380,000.00	\$7,967,913,05	\$7,969,299.47
2/29/2020	1.7619	1.000241	\$11,519.77	\$0.00	\$7,979,432.82	\$7,981,355,86
		0.999156	\$9,663.91	-\$500,000.00	\$7,489,096.73	\$7,482,775,93
3/31/2020	1.4261					
4/30/2020	1.0562	1.006320	\$252,785.07	-\$365,000.00	\$7,376,881.80	\$7,423,503.69
5/31/2020	0.8116	1.000753	\$257,981.53	-\$650,000.00	\$6,984,863.33	\$6,990,122.93
6/30/2020	0.6260	1.000567	\$3,792.41	-\$265,000.00	\$6,723,655.74	\$6,727,468.05
7/31/2020	0.4203	1.000420	\$2,450.14	-\$230,000.00	\$6,496,105.88	\$6,498,834.24
8/31/2020	0.3154	1.000355	\$1,793.03	\$740,321.13	\$7,238,220.04	\$7,240,789.61
9/30/2020	0.2565	1.000350	\$0.00	-\$200,000.00	\$7,038,220.04	\$7,040,683.42
10/31/2020	0.1890	1.000344	\$0.00	-\$195,000.00	\$6,843,220.04	\$6,845,574.11
11/30/2020	0.1592	1.000340	\$3,517.51	\$0.00	\$6,846,737.55	\$6,849,065.44
12/31/2020	0.1504	1.000331	\$874.36	-\$480,000.00	\$6,367,611.91	\$6,369,719.59
1/31/2021	0.1289	1.000160	\$705.63	\$0.00	\$6,368,317.54	\$6,369,336.47

### INVESTMENT REPORT, AUTHORIZATION AND REVIEW

Report for

Harris County MUD #132

Prepared for the reporting period ("Period") from

1/1/2021

to

1/31/2021

7////	1									
	Investment Pools	Rate	Beginni	ng Value for	Period	Gain (Loss) to	Deposits or	Endir	ig Value for Pe	riod
fund			Book	N.A.V.	Market	Market Value	(Withdrawals)	Book	N.A.V.	Market
OP	Logic (TexStar)	0.1289%	6,850,255.06	1.00033	6,852,522.49	0.00	(481,937.52)	6,368,317.54	1.00016	6,369,336.47
		0.1289%	6,850,255.06		6,852,522.49	0.00	(481,937.52)	6,368,317.54		6,369,336.47

Certificates of Deposits		Purchase	Term in	Begin Value	Interest accrued	Deposits or	Ending Value	Date of	Date of
fund		Value	Days	for Period	this period	(Withdrawals)	for Period	Purchase	Maturity
OA Spirit of Texas	1.80%	240,000.00	366	243,740.05	366.90	0.00	244,106.96	2/20/2020	2/20/2021
OA Veritex Bank	1.80%	240,000.00	366	243,740.05	366.90	0.00	244,106.96	2/20/2020	2/20/2021
OA Wallis State Bank	1.10%	240,000.00	365	242,162.63	224.22	0.00	242,386.85	3/8/2020	3/8/2021
OA Texan Bank	0.65%	240,000.00	365	240,756.49	135.07	0.00	240,891.57	7/8/2020	7/8/2021
OA Allegiance Bank	0.50%	240,000.00	182	240,575.34	23.01	(240,598.36)	0.00	7/10/2020	1/8/2021
OA Allegiance Bank	0.25%	240,000.00	365	0.00	39.45	246,066.99	246,106.44	1/8/2021	1/8/2022
	1.1313%	1,440,000.00	366	1,210,974.58	1,155.57	5,468.63	1,217,598.77		116
total investments	0.2878%	8,290,255.06	366	8,063,497.07	1,155.57	(476,468.89)	7,585,916.31	wam:	19

Compliance Statement.

The investments (reported on above) for the Period are in compliance with the investment strategy expressed

in the District's Investment Policy and the Public Funds Investment Act.

Review.

This report and the District's Investment Policy are submitted to the Board for its review and to make any changes

thereto as determined by the Board to be necessary and prudent for the management of District funds.

Signatures.

Myrtle Cruz, Inc. Vinvest.xls version 2.4

Investment Officer

(please sign & date)

Mary Jarmon - Recent PFIA Training Date: 10/2019

Bookkeeper (IVI

Karria Kay

-12-

# CERTIFICATE FOR RESOLUTION DESIGNATING AN ADDITIONAL MEETING PLACE OF THE BOARD

THE STATE OF TEXAS
COUNTY OF HARRIS
HARRIS COUNTY MUNICIPAL UTILITY DISTRICT NO. 132

We, the undersigned officers of the Board of Directors (the "Board") of Harris County Municipal Utility District No. 132 (the "District"), hereby certify as follows:

The Board convened in regular session, open to the public, on February 18, 2021, at 3:00 p.m., via teleconference, in compliance with the guidelines approved by the Office of the Governor of the State of Texas upon request of the Office of the Attorney General, temporarily suspending a limited number of open meeting laws to allow telephonic meetings and to avoid congregate settings in physical locations in response to the coronavirus disaster. The roll was called of the members of the Board, to-wit:

Tim Stine, President Don House, Vice-President Jerrel Holder, Secretary Michael Whitaker, Assistant Secretary Gregg Mielke, Assistant Secretary

All members of the Board were present, except the following:
\_\_\_\_\_\_\_. Whereupon among other business, the following was transacted at such Meeting: A written

### RESOLUTION DESIGNATING AN ADDITIONAL MEETING PLACE OF THE BOARD

was duly introduced for the consideration of the Board and read in full. It was then duly moved and seconded that such Order be adopted; and, after due discussion, such motion, carrying with it the adoption of such Order, prevailed and carried by the following votes:

AYES:	NOES:

A true, full, and correct copy of the aforesaid Order adopted at the Meeting described in the above and foregoing paragraph is attached to and follows this Certificate; such Order has been duly recorded in the Board's minutes of such Meeting; the above and foregoing paragraph is a true, full, and correct excerpt from the Board's minutes of such Meeting pertaining to the adoption of such Order; the persons named in the above and foregoing paragraph are the duly chosen qualified, and acting officers and members of the Board as indicated therein; each of the officers and members of the Board was duly and sufficiently notified officially and personally, in advance, of the time, place, and purpose of such Meeting, and that such Order would be introduced and considered for adoption at such Meeting; and such Meeting was open to the public, and public notice of the time, teleconference number, and purpose of such Meeting was given, all as required by the guidelines approved by the Office of the Governor of the State of Texas upon request of the Office of the Attorney General, temporarily suspending a limited

51140477.1 - 1 -

51140477.1 - 2 -

(district seal)

#### RESOLUTION DESIGNATING ADDITIONAL MEETING PLACE OF THE BOARD

THE STATE OF TEXAS	8
COUNTY OF HARRIS	\$
HARRIS COUNTY MUNICIPAL UTILITY DISTRICT NO. 132	8

WHEREAS, Section 49.062, Texas Water Code, as amended, authorizes the Board of Directors (the "Board") of Harris County Municipal Utility District No. 132 (the "District") to establish one or more meeting places for the Board inside and outside the boundaries of the District; and

WHEREAS, the Board deems it necessary to establish an additional meeting place of the District outside the boundaries of the District;

NOW, THEREFORE, BE IT RESOLVED BY THE BOARD OF DIRECTORS OF HARRIS COUNTY MUNICIPAL UTILITY DISTRICT NO. 132 THAT:

I.

An additional meeting place for the Board is hereby established at the Operations Building at the Atascocita Wastewater Treatment Plant, 5003 Atascocita Road, Humble, Texas 77346. The Board hereby finds that no suitable meeting place exists inside the District and the meeting place designated is within 10 miles of the boundaries of the District.

Such meeting place is hereby declared to be a public place for purposes of meetings of the Board. The public is invited to any meeting of the Board.

II.

Notice of the location of such meeting place shall be given by filing a true copy of this Resolution with the Texas Commission on Environmental Quality and also by publication of notice of the location of the meeting place in a newspaper of general circulation in Harris County, Texas.

The President or Vice President and the Secretary or Assistant Secretary of the Board are authorized to evidence adoption of this Resolution; and the President or Vice President and the attorneys for the District, or any of them, are authorized to do all other things proper and necessary to carry out the intent hereof.

\* \* \*

51140477.1 - 3 -





Harris County MUD 132
Operations Report for the month of
January
2/18/2021

Allen Jenkins Senior Account Manager

## **Executive Summary**

## **Previous Meeting Action Item Status**

Item	Location	Description	Status
Generator	LS #1	Motor Rebuild	Pending

# **Current Items Requiring Board Approval**

Request	Location	Description	Est. Cost

### **Compliance Summary**

- Water Distribution -- Monthly Bacteriological Samples were taken throughout the district. All came back compliant (no coliform found; no E. coli found).
- Current Annual Avg. CL2 Res. 1.82 Mg/l
- Wastewater Collection All Compliant

### **Operations Summary:**

- Potable Water Production
- Total water Billed for the month 16,864,000
- Total water Pumped for the month 19,717,000
- Accountability 88.8%
- Potable Water Distribution
- Repaired 1 water line leak
- Performed 1 Level and Sod

- Sanitary Sewer Collection
- Applied degreaser for the sewer lines
- Cleared 3 Sewer Stoppages in the district
- Repaired the sewer line on Perry oak
- Builder Services / Inspection
- Customer Care
- Delinquent letters mailed 73 on 1/11
- Delinquent Tags Hung 16 on 1/27
- Disconnects for non-Payment 7 on 2/1
- There is 1 account for Consideration to write offs this month totaling \$0.60
- There is 1 account for Consideration to send to Collections this month totaling \$67.04



OPERATIONS EXPENSES:			January 2021	8 MONTHS YTD
BASIC OPERATIONS			\$10,552.50	\$88,345.00
POSTAGE, MAILING, COPIES, ETC.			3,607.29	30,887.09
WATER TAPS NO.	0 RESIDENTIAL, 0	COMMERCIAL	0.00	24,002.90
SEWER TAPS NO.	0 RESIDENTIAL, 0		0.00	200.00
WATER PLANT MAINTENANCE	•		8,912.30	76,959.83
WATER LINE MAINTENANCE			19,580.42	316,878.92
SEWER LINE MAINTENANCE/DRAIN	NAGE DITCH		13,152.67	47,972.67
TEMPORARY METER			0.00	0.00
BUILDER LOT INSPECTION			0.00	0.00
LIFT STATION MAINTENANCE			14,225.66	126,799.59
ADMINISTRATIVE			148.36	3,631.57
CREDIT MEMO			0.00	0.00
TOTAL AMOUNT INVOICED			\$70,179.20	\$715,677.57
MAINTENANCE COSTS FOR LIFT S	TATION NUMBER	1	\$13,872.92	\$108,407.43
BUILDER DAMAGES	CURRENT	30-60 DAYS	60-90 DAYS	OVER 90 DY
CITY OF HOUSTON	\$0.00	\$0.00	\$0.00	\$16,369.06
	\$0.00	\$0.00	\$0.00	\$0.00
	\$0.00	\$0.00	\$0.00	\$0.00
	\$0.00	\$0.00	\$0.00	\$0.00
	\$0.00	\$0.00	\$0.00	\$0.00
TAP ACTIVITES				
WATER TAP FEES	0 RESIDENTIAL,		\$0.00	\$0.00
SEWER TAP FEES	0 RESIDENTIAL,		0.00	\$0.00
OTHER FEES/TEMP MTR	0 RESIDENTIAL,	0 COMMERC	0.00	\$0.00
ASSESSMENT FEES/BUILDER DEP			0.00	\$0.00
ENDING NUMBER OF WATER CON				1744
ENDING NUMBER OF WATER CON		IERCIAL		201
ENDING NUMBER OF SEWER CON	NECTIONS			1822
WATER BILL RECEIVABLES				
30 DAY				\$14,742.33
60 DAY				2,917.17
90 DAY				2,216.63

### **WATER PLANT OPERATIONS:**

	BEGINNING	ENDING	GALLONS	GALLONS
TOTAL WATER PUMPED	12/30/2020	1/27/2021	19,717,000	242,445,000
AMOUNT FLUSHED & WATER BREA	AKS & 151 Intercon	nect	358,500	5,870,700
AMOUNT BILLED			16,864,000	209,484,000
ESTIMATED INTERCONNECTION US	SAGE THIS PERIC	D FROM 152	0	0
PERCENT BILLED VS. PUMPED (INC	CLUDES INTERCO	NN)	87.35%	88.83%
GALLONS COMMERCIAL, APARTME	ENTS, IRRIGATION	1	7,116,000	84,624,000
GALLONS RESIDENTAIL			9,748,000	135,420,000

# HARRIS COUNTY MUNICIPAL UTILITY DISTRICT NO. 132 MAJOR MAINTENANCE SUMMARY January 2021



## **LIFT STATION MAINTENANCE**

1. Processed and paid invoices for rental generator at Lift Station 1 on January 20, 2021.

Cost: \$9,026.56



## **SEWER LINE MAINTENANCE**

1. Jet the sewer main at 8006 FM 1960 East to remove stoppage on December 10, 2020.

Cost: \$3,698.90

2. Jet the sewer main at 7903 Pine Green on December 12, 2020 to remove stoppage.

Cost: \$1,769.27

3. Jet the sewer main at FM 1960 at Pinehurst Trail on December 22, 2020 to remove stoppage.

Cost: \$1,593.52

4. Jet the sewer main to remove blockage and cleaned sewer overflow at 8415 Pines Place on January 15, 2021.

Cost: \$4,245.43

5. Removed sections of the driveway and hand dug to expose the sewer main at 20402 Perryoak after Centerpoint made repairs to the gas line that was sitting on top of the sewer main. Exposed the sewer main and taps and made repairs to the concrete line. Verified flow, backfilled and cleaned the area on January 4, 2021.

Cost: \$4,371.31



1. Leveled the area, replaced the sod and section of the driveway at 20518 Forest Stream on October 14, 2020 after water line repairs.

Cost: \$5,786.00

2. Exposed, removed and replaced the leaking service line at 20110 Atascocita Lake on January 5, 2021. Backfilled and cleaned the area.

Cost: \$2,994.38



1. There are no major maintenance items to report this month.

## **ADMINISTRATIVE MAINTENANCE**

1. There are no major maintenance items to report this month.

## **REQUEST BEING PRESENTED**

**PENDING** 

#### HARRIS COUNTY MUNICIPAL UTILITY DISTRICT NO. 132 HISTORICAL MAJOR MAINTENANCE SUMMARY Jan-21

REPAIR	WATER PLANT #1	
DATE	DESCRIPTION	COST
	INSTALLED SECURITY SYSTEM	\$1,680.12
	REPAIR LEAK ON PO4 PUMP	\$685.36
Mar-15	REPLACED BP3 OVERLOAD RELAY	\$740.74
Jun-15	REPLACED MERCOID SWITCH REPLACED AIR LINE	\$975.87 \$600.49
Jun-15	INSTALLED WELL LOANER MOTOR	\$1,320.23
	REPAIRED WELL 1	\$53,468.64
	WASHED AND CLEANED HPT	\$1,007.26
	INSTALLED WIRELESS PHONE SERVICE	\$741.03
Feb-16	WIRED IN BOOSTER PUMP 1 INSTALLED ALTITUDE GAUGE	\$549.83 \$591.72
Jun 16	REPLACED 12" CHECK VALVE	\$3,424.14
	INSTALL AUTO DIALER LOANER	\$942.36
Sep-16	CLEAN GST 1	\$15,892.56
	REPAIRED ATS	\$4,949.32
	ANNUAL WELL TEST	\$550.00
	REPAIRED AUTO DIALER	\$1,615.31 \$1,354.62
	REPLACED SOIL AND SEED REMOVED MANWAY	\$1,354.62 \$546.88
	CLEANED THE GST AND HPT	\$2,254,55
	REPAIRED BLEACH TANK DISPLAY	\$727.59
	CONNECTED AIR COMPRESSOR TO HPT	\$1,504.71
	REMOVED MANWAY	\$559.50
	REPAIRED BLEACH LINE	\$667.10
	CLEANED THE GST REINSTALLED MANWAY	\$4,770.49 \$769.91
	CLEANED GST AND HPT	\$6,234,49
	REPLACED BP CONTACTS & WP2	\$6,234.49
	REMOVED MANWAY	\$671.69
	CLEANED THE GST	\$1,782.73
	REPLACED WELL MOTOR	\$42,445.70
	REMOVED MANWAY	\$559.82
	CLEANED GST 1, HPT 1 AND 3 CLEANED WELL CONTACT	\$3,054.39 \$908.26
	REPAIRED HOA BP3	\$624.88
	REINSTALLED MANWAY	\$873.74
	REPLACED GASKET, REINSTALLED MANY	\$1,357.94
	REPLACED BATTERIES	\$585.43
	REINSTALLED MANWAY	\$891.83
	REPLACED MANWAY GASKET	\$858.36 \$836.65
	REMOVED MANWAY GST 2 CLEANED GST 2	\$836.65
	REINSTALLED MANWAY	\$5,101.70
	REPLACED AIR CONDITIONER	\$1,117.29
Aug-18	REPLACED AIR COMPRESSOR BELT	\$2,257.20
	REPLACED BP2 PACKING	\$647.68
	REPAIRED LEAKING AIR RELEASE VALVE	
	REPLACED SOFT START REPLACED AIR RELEASE VALVE	\$10,621.02 \$579.31
	REPLACED AIR RELEASE VALVE REPAIRED WELL MOTOR	\$579.31 \$29,801.20
	REPLACED HOA SWITCH	\$29,001.20
	REPLACED BLEACH PUMP	\$2,400.00
	REPLACED AC PRESSURE SWITCH	\$1,031.91
	INSTALLED BACKUP BLEACH PUMP	\$2,400.00
	REPLACED SOIL FROM BLEACH LEAK	\$2,453.95
	ADJUST A/C BELT	\$732.37
	CALIBRATE PLC REPLACE A/C BELT	\$2,878.74 \$1,274.35
	WELL TESTING	\$1,274.35
	REPLACED GENERATOR BATTERIES	\$1,210.00
	REPLACED BP4MOTOR	\$17,385.50
	REPAIRED GENERATOR EXHAUST	\$3,755.30
	PURCHASED BLEACH PUMP ROLLER	\$1,949.24
	SEALED WELL BASE	\$617.11
	REPAIRED BULK HEAD BYPASSED CONTROLS AND ADJUSTED SOFT STA	\$508.83 \$1,923.82
		\$265,366.94
	TOTAL	

REPAIR	WATER PLANT #2	
DATE	DESCRIPTION	COST
Jan-15	INSTALLED SECURITY SYSTEM	\$1,321.6
Jan-15	REPLACED HPT PRESSURE SWITCH REPLACE VENT SCREEN ON GST 2	\$716.8
Feb-15	REPLACE VENT SCREEN ON GST 2	\$523.3
		\$566.7
Jun-15	RESET SOFT START REPLACED BOOSTER PUMP 2 BREAKER	\$1,287.4 \$5,977.9
	REPLACED WELL MOTOR	\$32,302.6
Cop 15	REMOVED MANWAY	\$538.6
	REPAIRED WELL METER	\$4,364.8
	CLEANED HPT	\$815.3
Feb-16	REPAIRED BOOSTER PUMP MOTOR 1	\$4,199.5
Nov-15	REPLACED GENERATOR TRANSFER SWITCH	\$18,063.2
	REPLACED OVERLOAD BLOCK	\$1,039.5
	ANNUAL WELL TEST	\$550.0
Nov-16	PULLED BOOSTER PUMP MOTOR 3 DEWIRED AND WIRED BP MOTOR 3	\$517.2
	REPAIRED BP MOTOR 3	\$1,493.6
	REPLACED HPT PROBES	\$5,696.2 \$967.5
	PULLED BP2 MOTOR	\$1,196.5
	REINSTALLED BP MOTOR 1	\$3,631.5
May-17	INVESTIGATED GENERATOR TRANSFER	\$559.1
Aug-17	CHECKED IN WATER PLANT 1 AND 2	\$509.7
0 42	DEBIOTALLED MANUALY	
Nov-17	CLEANED AND REINSTALL MANWAY GST	\$1,103.2
Sep-17	VACTORED AND CLEANED GST	\$3,995.0
Feb-18	INSTALL/REMOVE TEMP WIRING	\$577.6
Feb-18	REPLACE CHEMICAL ROOM BREAKER	\$716.3
Apr-18	INSTALLED LOANER BREAKER	\$1,742.5
Apr-18	REPLACED BOLTS ON SECURITY LIGHT POLE	\$846.7
May-18	REPLACED BOLTS ON SECURITY LIGHT POLE PUCHASED CONTROL TRANSFORMER REPLACED BOOSTER PUMP 3 STARTER REPLACED SITE GLASS AND SUPPORTS	\$4,790.7
May-18	REPLACED BOOSTER PUMP 3 STARTER	\$4,232.1
Aug-18	REPLACED SITE GLASS AND SUPPORTS	\$736.2
	REPLACED BP MOTOR 1 REPAIR BP2	\$5,992.5 \$5.041.6
	REPLACED 12" GATE VALVE	\$3,749.1
	INSTALLED LEVEL TRANSDUCER	\$1,146.4
	REINSTALLED MANWAY	\$1,063.4
Ech 10	CET COT CONTROL C	\$612.6
Feb-19	REPLACED WELL MOTOR CONTACTS	\$1,637.4
Feb-19	PURCHASED AIR RELEASE VALVE	\$2,490.4
Mar-19	REINSTALLED GST 2 MANWAY	\$859.6
Mar-19	GLEANED GST 2	\$4,950.0
Apr-19	CLEANED AIR RELEASE VALVE	\$951.3
May-19	REPLACED TIMER	\$1,015.8
	REPLACED BLEACH PUMP	\$2,400.0
Jun-19	REPLACED LEAKING BLEACH PIPE	\$617.1
	INSTALLED BACKUP BLEACH PUMP	\$2,400.0
	INSTALLED BACKUP BLEACH PUMP ADJUSTED MILTRONIICS	\$2,400.0 \$1,123.2
	REPAIR AIR RELEASE VALVE	\$1,123.2 \$543.1
	REPAIR AIR RELEASE VALVE REPAIRED LIGHTS/SECURITY	\$543.1 \$840.0
	REPAIRED AIR RELEASE VALVE	\$3,462.1
Mar-20	REPLACED BLEACH PUMP TUBE	\$873.5
Mar-20	INSTALL SURGE PROTECTION	\$2,964.0
	REPAIR LIGHTS	\$1,576.1
		\$3,365.6
Apr-20	REPLACED GENERATOR BATTERIES	\$698.3
Apr-20	REPLACED LED LIGHTS	\$1,452.9
	TOTAL	\$160.421.9

DATE	DESCRIPTION	COST
Jan-15	INSTALLED SECURITY SYSTEM	\$1,288.0
Jan-15	REPLACED GENERATOR BATTERIES	\$667.0
Jan-15	RESET GENERATOR ANNUCIATOR	\$610.5
Mar-15	RESET LIFT PUMP 3	\$1,482.4
	MONITORED LIFT STATION	\$3,005.9
Feb-16	FABRICATED PANEL	\$830.6
	INSTALLED BATTERY CHARGER	\$555.1
	DERAGGED LIFT PUMPS	\$2,080.8
	REPLACED NATURAL GAS LINE	\$1,130.4
	MODIFIED CHECK VALVE	\$756.5
	REINSTALLED LP3	\$1,629.1
	CLEANED LIFT STATION	\$28,429.5
	CLEANED LP 1	\$1,402.6
Aug-16	CLEANED BOTH LPS	\$2,012.4
	PURCHASE LIFT PUMPS	\$85,987.5
	PULL AND CLEAN LIFT PUMPS	\$1,903.7
	INSTALL LP 3	\$1,280.7
	REPLACED BREAKERS AND OVERLOADS	\$6,292.4
	PULL AND CLEAN LP 1 AND 2	\$918.1
	CLEANED LIFT STATION AFTER HURRICANE	\$9,682.8
	REPLACED RELAYS	\$601.4
	REPLACED VENT	\$2,133.5
	REPLACED GENERATOR BATTERIES	
		\$1,091.7
	PULLED AND CLEANED LIFT PUMPS	\$1,112.3
	PULLED AND CLEANED LIFT PUMPS	\$847.7
	PULLED AND CLEANED LIFT PUMPS	\$955.0
	REAPRIED GUIDE RAILS	\$1,067.0
	PULL LP2	\$1,102.0
	REPLACE DAMPENER	\$916.2
	CLEANED LIFT STATION	\$5,459.6
	REPLACED SURGE PROTECTION	\$1,088.4
	INSTALLED CONTROL PANEL EXHAUST FAN	\$2,303.9
	REPAIRED RAILS	\$2,661.1
	INSTALLED SOFT START	\$2,792.4
	REPAIRED LIFT PUMP 2	\$17,500.5
	WIRED IN AND TESTED LP2	\$566.8
	PULLED LP 1	\$989.5
	PURCHASED GUIDE RAIL BRACKET	\$825.0
	REPAIRED LP 1	\$18,168.4
Apr-18	REPAIRED MIXER PUMPS	\$1,531.6
Apr-19	PULL LP 3	\$516.4
May-19	CLEANED LIFT STATION DUE TO GREASE	\$25,808.1
Jun-19	REPLACED GENERATOR BATTERIES	\$643.6
Aug-19	REPLACED LP3 CONTACTS	\$1,722.8
	PULL LP 2	\$1,053.7
Oct-19	WIRE IN AND TEST LP2	\$1,071.0
	PICK UP/DELIVER MIXERS	\$536.0
	REPAIRED LP2 CHECK VALVE	\$2,761.3
	ADDITIONAL LS CLEANING	\$6,068.0
	REPAIRED GUIDE RAIL	\$5,824.5
Mar-20	REPLACE AUTO DIALER KEYPAD	\$1,622.7
	PURCHASED/INSTALLED MIXERS	\$22,241.9
	CLEANED LIFT PUMPS	\$1,176.3
	REPAIRED 2" AIR RELEASE VALVE	\$509.1
	DEWIRED LP 1	\$1,186.2
	PULL AND CLEAN LP 1 AND 2	\$1,182.9
	INSTALL SPARE LP	\$1,075.1
	CLEANED CHECK VALVE 1	\$1,279.0
	REPAIRED LP 1	\$24,109.3
	INSTALLED RENTAL GENERATOR	\$10,441.8
	REPLACED FLOATS	\$1,184.2
	REPLACED MISSING GENERATOR CABLES	\$1,703.3
	PULLED AND DELIVERED MIXERS TO SHOP	\$1,587.5
	CLEANED LS	\$8,764.3
	GENERATOR RENTAL	\$9,026.5
	GENERATOR RENTAL TOTAL	\$9,026.5 \$348,758.1

LIFT STATION #1

	LIFT STATION #2	
REPAIR DATE	DESCRIPTION	COST
Apr-16 DE	RAGGED PUMPS	\$1,392.91
Mar-17 INS	TALLED NEW CABLE HOLDERS	\$1,073.97
May-17 CLI	EANED LIFT STATION	\$859.60
Jul-17 NO	POWER/TRANSFER SWITCH GLITCH	\$1,463.09
Oct-17 CLI	EANED ATS AFTER HURRICANE	\$582.88
Apr-18 PU	LLED LP3	\$715.18
Jun-18 RE	PLACED LP3	\$12,164.02
Jun-18 CLI	EANED LIFT STATION	\$2,246.24
	PLACED GENERATOR	\$37,950.00
	PLACED LP2 IMPELLER	\$3,968.13
Dec-18 RE	PLACED LP1 IMPELLER	\$3,982.48
Jan-19 RE	PLACED LP 1 HANDLE	\$715.74
May-19 CLI	EANED LIFT STATION	\$2,020.88
	LL AND CLEAN LP1	\$563.98
	DATE DIALER	\$537.73
Oct-20 CLI	EANED LIFT STATION	\$1,573.39
то	TAL	\$71,810.22

	LIFT STATION #3	
REPAIR DATE	DESCRIPTION	COST
Feb-15 REF Nov-15 REF Oct-16 CLE May-17 CLE Aug-17 PUL Aug-17 PUL Sep-17 REF Sep-17 REF Sep-17 RFF Apr-18 DEV May-18 REF Jun-18 VAC Sep-18 REF Jan-19 REF May-19 CLE May-19 CLE Sep-20 REF	AIRED GATE	\$1,311.01 \$449.35 \$459.35 \$450.55 \$450
тот	"AL	\$75,517.54

WATER LINE REPAIRS		Dec-16 7501 FM 1960 EAST - C	\$23,597.73
REPAIR DATE ADDRESS	COST	Feb-17 20006 LUCIA - I Jan-17 20266 IVY POINT - C Feb-17 8102 TWELFTH FAIRWAY - C	\$2,046.02 \$2,705.39 \$735.54
Jan-15 8627 PINES PLACE - C Jan-15 ATASCOCITA TRACE;ATASCOCITA RD Feb-15 W LAKE HOUSTON;FM 1960 Feb-15 20350 ALLEGRO SHORES - I	\$4,328.75 \$1,863.59 \$1,736.47 \$1,148.67	Mar-17 8319 LAUREL LEAF - C Mar-17 20010 FAWN HOLLOW - C Mar-17 8739 PINES PLACE - C Apr-17 19926 EIGHTEENTH FAIRWAY - I	\$4,390.59 \$2,341.45 \$6,007.08 \$2,120.55
Mar-15 8338 ATASCOCITA LAKE WAY - C Mar-15 8406 ATASCOCITA LAKE WAY - C	\$2,408.44 \$2,491.30	Apr-17 19510 SUNCOVE - C May-17 8619 PINES PLACE - C	\$2,603.08 \$2,353.85
Jun-15 21222 ATASCOCITA PLACE - I Jun-15 PINE ECHO; PINE SHORES - C Jun-15 KINGS RIVER; ATASCOCITA SHORES - I Jun-15 7803 LAKE MIST - C	\$2,135.64 \$4,643.85 \$2,467.00 \$57,350.34	May-17 20335 ACAPULCO COVE - I May-17 8323 LAUREL LEAF - C May-17 7815 MAGNOLIA COVE CT Jun-17 8750 FM 1960 E	\$2,286.13 \$3,258.79 \$2,803.37 \$913.13
Jun-15 20422 PERRYOAK - C Jun-15 8203 MAGNOLIA GLEN - I Jun-15 20315 ARROW COVE - C	\$3,480.62 \$2,861.71 \$3,915.68	Jun-17 8811 PINE SHORES DR Jun-17 20411 SPOONWOOD DR Jun-17 8735 PINES PLACE DR - C	\$768.65 \$2,153.64 \$3,545.23
Jun-15 PINE ECHO; PINE SHORES - I Jul-15 20339 ATASCOCITA SHORES - C Jul-15 CLEANED AND OPERATED VALVES	\$3,967.68 \$6,434.08 \$10,293.06	Jun-17 7411 FM 1960 E	\$1,692.04 \$1,118.25 \$2,794.00
Jul-15 19611 PINE CLUSTER - C Sep-15 7903 DEATON - C Aug-15 8003 HURST FOREST - C	\$1,263.90 \$2,727.43 \$993.98	Jul-17 REPAIRED 7 COMMERCIAL METERS Jul-17 REPAIRED 5 COMMERCIAL METERS May-17 MATERIALS FOR 16 VALVES Jul-17 INSTALLED INTERCONNECT VALVE	\$577.50 \$17,811.55 \$11,438.22
Aug-15 19711 HURSTWOOD - C Oct-15 20510 SUNNY SHORES - C Oct-15 20206 ATASCOCITA LAKE Oct-15 8334 BUNKER BEND - C	\$993.98 \$3,199.05 \$1,366.75 \$7,911.10	Jul-17 7915 DEATON - I Aug-17 8018 PINE CUP DR Aug-17 20310 Arrow Cove Dr Sep-17 8323 REBAWOOD - C	\$999.10 \$955.98 \$1,036.75 \$10,216.71
Oct-15 7802 HURST FOREST - C Aug-15 8315 SHORE GROVE - C	\$1,788.86 \$514.21	Sep-17 8026 SEVENTEENTH GREEN - I Sep-17 7807 CHERRY PLACE CT - C	\$2,266.92 \$9,872.10
Oct-15 20543 ATASCOCITA SHORES - C Oct-15 8723 PINES PLACE - C Oct-15 20506 ATASCOCITA SHORES - C Sep-15 20310 SPOONWOOD - C	\$3,394.63 \$3,747.85 \$3,661.83	Oct-17 8930 SHORE VIEW - C Oct-17 8723 PINES PLACE - C Oct-17 8030 TWELFTH FAIRWAY - C	\$1,493.69 \$2,539.85 \$3,143.95
Sep-15 7065 FM 1960 - I Oct-15 7710 HURST FOREST - C	\$11,368.97 \$1,182.14 \$4,325.73	Oct-17 20422 WOODSONG - C Oct-17 19611 PINE ECHO - C Oct-17 20510 PERRYOAK - C	\$1,668.37 \$7,316.28 \$1,507.52
Oct-15 8906 SHOREVIEW - I Oct-15 19607 AUTUMN CREEK - C Oct-15 8331 LAUREL LEAF - C Oct-15 19523 AUTUMN CREEK - C	\$1,691.54 \$2,661.06 \$3,068.52 \$5,227.53	Jul-17 8300 FM 1960 METER Oct-17 8410 TIMBER VIEW - C Oct-17 8410 BUNKER BEND - C Nov-17 20430 PERRYOAK-C	\$9,362.10 \$2,079.00 \$2,578.62 \$8,210.09
Oct-15 6300 FM 1960 Oct-15 6301 FM 1960 Oct-15 20319 ATASCOCITA SHORES Oct-15 19606 HURSTWOOD - C	\$5,442.06 \$9,045.70 \$2,863.62	Dec-17 KINGS PARKWAY - HYDRANT - Dec-17 ATASCA OAKS - HYDRANT Dec-17 ATASCA OAKS - HYDRANT Dec-17 ATASCA OAKS/KINGS PARKWAY - HYDRANT	\$2,139.33 \$748.31 \$3,731.55
Oct-15 7807 BEAVER LAKE - C Oct-15 8930 SHOREVIEW - C Oct-15 8218 AMBER COVE - C	\$6,303.04 \$1,034.92 \$1,171.50	Dec-17 8423 REBAWOOD - C Dec-17 20419 ATASCOCITA SHORES Jan-18 8010 REBAWOOD - C	\$4,573.32 \$2,359.29 \$3,666.96
Oct-15 8022 TWELFTH FAIRWAY - C Oct-15 19703 SWEET FOREST - C Nov-15 20407 SUNNY SHORES - C	\$12,269.95 \$1,919.39 \$2,556.33	Jan-18 ATASCA OAKS HYDRANT Jan-18 20015 LEGEND OAKS - C Jan-18 8726 TIMBER VIEW - C	\$605.33 \$3,448.57 \$2,375.25
Nov-15 19515 GAMBLE OAK - C Nov-15 20006 LEGEND OAK - C Nov-15 20339 ALLEGRO SHORES - C Dec-15 20411 PERRYOAK - I	\$1,568.42 \$4,049.35 \$4,935.76 \$1,902.17	Feb-18 8118 PINE GREEN - C Feb-18 8603 SUMMIT PINES - C Mar-18 8338 ATASCOCITA LAKE WAY - C Mar-18 8731 PINES PLACE - C	\$3,106.23 \$2,019.63 \$4,431.94 \$3,431.57
Nov-15 20115 MAGNOLIA BEND - C Jan-16 8218 AMBER COVE - I	\$1,644.72 \$1,903.00	Apr-18 8214 SHOREGROVE - C	\$8,804.99 \$6,436.23
Nov-15 20014 EIGHTEENTH FAIRWAY - I Dec-15 20115 ATASCOCITA SHORES - I Jan-16 8007 SEVENTEENTH GREEN - C	\$6,256.40 \$4,903.00 \$2,936.31	Apr-18 8019 REBAWOOD - C Apr-18 8331 LAUREL LEAF - C Apr-18 19918 EIGHTEENTH FAIRWAY - C	\$2,935.94 \$1,522.39 \$1,130.34
Jan-16 19511 SWEETGUM FOREST - C Nov-15 8602 PINE SHORES - I Aug-15 20015 PINEHURST BEND - I	\$2,225.98 \$2,102.09 \$556.01	Apr-18 20419 SPOONWOOD - C Apr-18 7814 TWELFTH FAIRWAY - C May-18 8014 PINE CUP - C	\$3,145.69 \$4,227.35 \$3,541.21
Feb-16 8230 MAGNOLIA GLEN - C Feb-16 20510 RIVERSIDE PINES - C Feb-16 8003 HURST FOREST - C	\$1,959.73 \$6,046.17 \$4,834.19 \$3,280.48	May-18 19520 PINEHURST TRAIL - C May-18 ATASCA OAKS;FM 1960-C May-18 20502 RIVERSIDE PINES - I Jun-18 20007 PINEHURST BEND - I	\$6,334.31 \$3,150.28 \$1,923.14 \$2,164.48
Feb-16 8003 HURST FOREST - C Nov-15 20010 EIGHTEENTH FAIRWAY - I Jan-16 8014 PINE CUP - I Mar-16 20315A SUNNY SHORES - C Dec-15 8200 FM 1980 FAST - C	\$3,280.48 \$2,097.78 \$3,048.30 \$2,444.82	Jun-18 20007 PINEHURST BEND - I Jun-18 8211 LAKE SHORE VILLA - I Jun-18 8710 FM 1960 Jun-18 20263 ATASCOCITA SHORES - I	\$2,164.48 \$1,868.61 \$4,686.21 \$1,517.70
Dec-15 8300 FM 1960 EAST - C Mar-16 19619 GAMBLE OAK - C Apr-16 8202 SHOREGROVE - C Apr-16 19726 SWEET FOREST - I	\$3,442.58 \$1,601.23 \$940.57	Jun-18 8735 PINES PLACE - I Jun-18 8734 PINES PLACE - C Jun-18 8750 FM 1960 E	\$1,389.46 \$2,538.19 \$778.31
May-16 8322 SHOREGROVE - I May-16 ATASCA OAKS FV - C May-16 20323 ATASCOCITA SHORES - C Mar-16 2003 PINEHURST PLACE - C	\$716.40 \$2,986.82	Aug-18 20019 SWEETGUM FOREST - I	\$3,458.34 \$7,779.47
Mar-16 20003 PINEHURST PLACE - C May-16 21222 ATASCOCITA PINES - C Jun-16 8202 ARROW COVE - C	\$3,146.90 \$8,421.19 \$1,603.25 \$5,925.15	Aug-18 8731 PINES PLACE - C Aug-18 20228 SUNNY SHORES - C Aug-18 20607 ATASCOCITA SHORES - C Aug-18 7806 PINE GREEN - C	\$2,620.43 \$4,672.74 \$1,502.12 \$2,125.90
Jul-16 8015 SEVENTEENTH GREEN - C Jul-16 19623 AUTUMN CREEK - C Jul-16 8722 SUMMIT PINES - I	\$2,039.37 \$7,138.91 \$664.23	Aug-18 ATASCOCITA SHORES Aug-18 8306 BUNKER BEND - C Aug-18 20015 LEGEN OAKS - C	\$12,704.48 \$2,266.60 \$2,579.92
Jul-16 19511 NEHOC - I Jul-16 7807 CHERRY PLACE CT - I May-16 7815 LAKE MIST COURT - I	\$1,042.55 \$2,037.52 \$6,193.83	Sep-18 20327 ACAPULCO COVE - C Sep-18 8222 AMBER COVE - C Sep-18 8615 SUMMIT PINES - C	\$4,867.77 \$4,297.22 \$756.73
Jul-16 19507 AUTUMN CREEK - C Aug-16 20347 ACAPULCO COVE - C Aug-16 7707 PINE CUP - I	\$2,703.02 \$3,782.50 \$1,962.85	Oct-18 8519 REBAWOOD - C Oct-18 20330 ATASCOCITA SHORES - I Oct-18 20320 ATSCOCITA SHORES - C	\$4,589.81 \$5,149.74 \$5,654.12
Sep-16 8906 SHOREVIEW - I Sep-16 8319 SHOREVIEW - I Sep-16 8523 PINES PLACE - C Oct-16 19619 AUTUMN CREEK - I	\$2,270.74 \$1,115.74 \$3,078.73	Sep-18 8203 AMBER COVE - C Jan-19 20323 ALLEGRO SHORES - C Jan-19 8954 SHIREVIEW - C Jan-19 20526 PERRYOAK - C	\$3,281.84 \$1,426.55 \$3,133.26
Oct-16 8115 PINE GREEN - C Oct-16 20103 MAGNOLIA BEND - C	\$1,015.41 \$1,997.90 \$3,567.03	Jan-19 20014 EITHGEENTH FAIRWAY - C Jan-19 20515 RIVERSIDE PINES - C	\$4,308.30 \$4,679.65 \$2,197.77
Oct-16 8322 SHOREGROVE - I Nov-16 8122 TWELFTH FAIRWAY - C Nov-16 20018 PINEHURST PLACE - C	\$2,416.66 \$2,382.16 \$969.47 \$3,655.78	Dec-18 18918 TOWN CENTER - C Feb-19 8523 ATSCOCITA LAKE - I Feb-19 6909 ATASCOCITA RD - I Mar-19 8510 PINES PLACE - C	\$8,337.57 \$2,681.76 \$4,981.66 \$2,932.66
Oct-16 6725 ATASCOCITA ROAD - C Nov-16 8010 TWELFTH FAIRWAY - C Nov-16 19918 SWEETGUM FOREST - C	\$3,400.30 \$2,748.21 \$1,653.26	Mar-19 19511 SHOREVIEW - I Mar-19 18915 ATASCA OAKS - C	\$2,347.55 \$767.27
Nov-16 20015 MAGNOLIA BEND - I Nov-16 6626 FM 1960 EAST - C Nov-16 8111 PINE GREEN - C Dec-16 7910 SEVENTEENTH GREEN - C	\$3,515.75 \$2,094.02 \$4,720.61	Mar-19 7806 BEAVER LAKE - C Mar-19 8247 MAGNOLIA GLEN - I Apr-19 8343 ATASCOCITA LAKE WAY - I Apr-19 KINGS PARKWAY;FM 1960	\$3,399.42 \$1,271.55 \$5,779.41 \$4,448.37
Dec-16 20331 ACAPULCO COVE - C Dec-16 20342 ALLEGRO SHORES - C Jan-17 7514 PINEHURST TRAIL - C	\$4,653.77 \$4,723.76 \$2,468.99	May-19 8303 ACAPULCO COVE - I May-19 8346 ATASCOCITA LAKE WAY - C May-19 DISTRICT AREA - METER TESTING	\$2,789.52 \$4,363.14 \$12.111.00
Jan-17 8406 ATASCOCITA LAKE WAY - C	\$2,094.11	Jun-19 7711 PINE CUP -C Jun-19 8019 SEVENTEENTH GREEN - C Jun-19 20007 EIGHTEENTH FAIRWAY - I	\$3,314.00 \$8,023.69 \$2,741.94
		Jun-19 7211 ATASCOCITA ROAD - I Jun-19 6603 ATASCOCITA ROAD - I Jun-19 8307 LAUREL LEAF - I	\$676.47 \$1,401.13 \$2,899.79
		Jul-19 7525 FM 1960 - I Jul-19 8419 PINE SHORES - C Jul-19 KINGS PARKWAY FV - C	\$2,832.29 \$5,084.61 \$2,641.50
		Aug-19 8502 FM 1960 - C Aug-19 8300 FM 1960 - C Aug-19 8742 TIMBER VIEW - C	\$3,212.52 \$1,322.76 \$10,641.36
		Aug-19 8514 PINES PLACE - C Aug-19 20111 EIGHTEENTH FAIRWAY - I Aug-19 8300 FM 1960 - I	\$4,298.80 \$1,941.12 \$3,996.45
		Sep-19 8603 PINES PLACE - C Oct-19 19703 SWEETGUM FOREST - I Oct-19 20403 WOODSONG - I Oct-19 8026 TWEELTH FAIRWAY - C	\$5,173.78 \$1,468.25 \$1,072.41
		Oct-19 8026 I WEFLITH FAIRWAY - C Oct-19 20700 ATASCOCITA SHORES - I Oct-19 SUNNY SHORES - C Oct-19 20230 ATASCOCITA LAKE - C	\$4,164.82 \$1,115.54 \$2,476.59 \$1,947.71
		Oct-19 19619 PINE CLUSTER - C Oct-19 PINE ECHO - C Oct-19 PINES PLACE - C	\$3,702.60 \$2,893.00 \$27.052.51
		Nov-19 7011 FM 1960 - C Dec-19 20266 IVY POINT - C Dec-19 20123 SUNN Y SHORES - C	\$8,828.37 \$3,246.32 \$4,088.15
		Dec-19 19514 SANDY SHORE - C Dec-19 20914 ATASCOCITA POINT - C Jan-20 8423 ATSCOCITA LAKE WAY - C	\$3,340.57 \$4,932.70 \$3,494.87
		Jan-20 20415 WOODSONG - I Jan-20 8318 BUNKER BEND - C Jan-20 8727 PINES PLACE - C	\$2,375.39 \$3,834.88 \$5,074.19
		Jan-20 7503 KINGS RIVER - C Jan-20 7702 PINEHURST SHADOW - C Mar-20 8247 MAGNOLIA GLEN - i	\$3,475.19 \$5,211.67 \$1,407.81
		Feb-20 20514 PERRYOAK - I Feb-20 8015 SEVENTEENTH GREEN - C Feb-20 19503 ATASCOCITA SHORES - I	\$1,228.68 \$8,899.16 \$3,740.17
		Mar-20 19907 PINEHURST TRAIL - I Mar-20 20220 ATASCOCITA SHORES - C Mar-20 8503 PINES PLACE - c	\$4,387.88 \$2,887.00 \$3,289.96
		Feb-20 20226 ATASCOCITS SHORES - C Apr-20 20507 FOREST STREAM - I Apr-20 19623 HURSTWOOD - I Apr-20 8114 PINE GREEN - c Apr-20 8502 PINES PLACE - I	\$1,131.41 \$1,533.44 \$1,207.69 \$3,466.05
		May-20 7811 TAMARRON COURT - C May-20 19510 SWEETGUM FOREST - C	\$1,961.91 \$8,874.93 \$3,317.36
		May-20 20410 PERRYOAK - I May-20 8707 PINES PLACE - I May-20 20119 ATASCOCITA SHORES - I May-18 1 NOBLE RUN - I	\$1,679.26 \$2,152.24 \$3,768.72 \$513.87
		May-20 8407 PINE SHORES - C	\$1,706.43 \$3,083.68 \$1,207.69 \$3,052.98
		May-22 DU000 SUNIVI FIGURES - C Jun-20 7821 FM 1960 E - C Jul-20 20246 ATASCOCITA LAKE - C Aug-20 19710 SWEET FOREST - I Jul-20 20406 DAWN MIST - I Aug-20 21102 ATASCOCITA PINES - C	\$3,219.16 \$1,600.83 \$3,048.76
		Aug-20 19710 SWEET FOREST - I Jul-20 20406 DAWN MIST - I Aug-20 21102 ATASCOCITA PINES - C Aug-20 20510 RIVERSIDE PINES - C Aug-20 20507 TWELFTH FARWAY - C Aug-20 20510 PERRYOAK - C Sep-20 20510 PERRYOAK - C Sep-20 20510 PERRYOAK - C	\$2,261.27 \$3,812.63 \$3,330.52
		Sep-20 FM 1960 Sep-20 20518 FOREST STREAM - C	\$2,237.24 \$9,314.38 \$5,203.91 \$9.852.50
		Sep-20 8338 BUNKER BEND - I Oct-20 19818 SWEETGUM FOREST - C Oct-20 8003 SEVENTEENTH GREEN - C	\$2,255.06 \$4,106.41 \$4,457.91
		Oct-20 8002 TWELFTH FAIRWAY - I Oct-20 8300 FM 1960 - C Oct-20 FM 1960	\$2,493.66 \$2,290.03 \$18,984.35
		Nov-20 8311 ATASCOCITA LAKE - I Dec-20 20319 SPOONDWOOD - I Jan-21 20110 ATASCOCITA LAKE - I	\$3,494.13 \$2,915.18 \$2,994.38
TOTAL	\$384,808.40	GRAND TOTAL	\$1,546,558.96

# HARRIS COUNTY MUNICIPAL UTILITY DISTRICT NO. 132 HISTORICAL MAJOR MAINTENANCE SUMMARY Expenses \$2000 and Over Jan-21

	WATER PLANT #1	
REPAIR		
DATE	DESCRIPTION	COST
I 45 DEDI 44	DED MEDOOID OMITOU	<b>075.07</b>
	CED MERCOID SWITCH	\$975.87
Jul-15 REPLAC	CED AIR LINE LED WELL LOANER MOTOR	\$600.49
		\$1,320.23
Nov-15 REPAIR		\$53,468.64
	CED 12" CHECK VALVE	\$3,424.14 \$15.892.56
Sep-16 CLEAN Sep-16 REPAIR		\$4.949.32
Aug-17 CLEAN		\$4,949.32 \$4,770.49
	ED THE GST ED GST AND HPT	\$6,234.49
	CED BP CONTACTS & WP2	\$6.923.54
	CED WELL MOTOR	\$42.445.70
	ED GST 1, HPT 1 AND 3	\$3,054.39
Jun-18 CLEAN		\$5,101.70
	CED AIR COMPRESSOR BELT	\$2,257.20
	CED SOFT START	\$10.621.02
	ED WELL MOTOR	\$29.801.20
	ED WELL MOTOR	\$29,801.20
	CED BLEACH PUMP	\$2,400.00
	LED BACKUP BLEACH PUMP	\$2,400.00
	CED SOIL FROM BLEACH LEAK	\$2,453.95
Oct-19 CALIBR		\$2,878.74
May-20 REPAIR		\$17.385.50
	GENERATOR EXHAUST	\$3,755.30
Jan-21 GENERA		\$9,026.56
TOTAL		\$261,942.23

	WATER BLANT "C	
	WATER PLANT #2	
REPAIR		
DATE	DESCRIPTION	COST
	REPLACED BOOSTER PUMP 2 BREAKER	\$5,977.91
	REPLACED WELL MOTOR	\$32,302.60
	REPAIRED WELL METER	\$4,364.80
	REPAIRED BOOSTER PUMP MOTOR 1	\$4,199.53
	REPLACED GENERATOR TRANSFER SWITCH	T
Dec-16	REPAIRED BP MOTOR 3	\$5,696.21
	REINSTALLED BP MOTOR 1	\$3,631.57
	VACTORED AND CLEANED GST	\$3,995.07
	PUCHASED CONTROL TRANSFORMER	\$4,790.72
	REPLACED BOOSTER PUMP 3 STARTER	\$4,232.10
	REPLACED BP MOTOR 1	\$5,992.59
	REPAIR BP2	\$5,041.69
	REPLACED 12" GATE VALVE	\$3,749.19
Feb-19	PURCHASED AIR RELEASE VALVE	\$2,490.40
Mar-19	GLEANED GST 2	\$4,950.00
Jun-19	REPLACED BLEACH PUMP	\$2,400.00
Jul-19	INSTALLED BACKUP BLEACH PUMP	\$2,400.00
Feb-20	REPAIR AIR RELEASE VALVE	\$3,462.13
Mar-20	INSTALL SURGE PROTECTION	\$2,964.07
Mar-20	REPLACED GST LEVEL GAUGE	\$3,365.61
	TOTAL	\$117,739.78

	LIFT STATION #1	
REPAIR DATE	DESCRIPTION	COST
	2_00	• • • • • • • • • • • • • • • • • • • •
Apr-16	DERAGGED LIFT PUMPS	\$2,080.85
Jul-16	CLEANED LIFT STATION	\$28,429.56
Jun-16	PURCHASE LIFT PUMPS	\$85,987.55
Sep-16	REPLACED BREAKERS AND OVERLOADS	\$6,292.44
	CLEANED LIFT STATION AFTER HURRICANE	\$9,682.83
	REPLACED VENT	\$2,133.56
Oct-18	CLEANED LIFT STATION	\$5,459.65
Oct-18	INSTALLED CONTROL PANEL EXHAUST FAN	\$2,303.94
Nov-18	REPAIRED RAILS	\$2,661.12
Nov-18	INSTALLED SOFT START	\$2,792.44
Jan-19	REPAIRED LIFT PUMP 2	\$17,500.57
Apr-19	REPAIRED LP 1	\$18,168.47
May-19	CLEANED GREASE FROM LIFT STATION	\$25,808.13
Aug-19	REMOVE RAGS FROM LP3	\$1,278.65
	CLEANED GREASE FROM LIFT STATION	\$13,191.49
	REPLACED LP3 CONTACTS	\$1,722.82
	REPAIRED LP2 CHECK VALVE	\$2,761.35
	ADDITIONAL LS CLEANING	\$6,068.09
	PURCHASED/INSTALLED MIXERS	\$22,241.95
	REPAIRED LP 1	\$24,109.38
	INSTALLED RENTAL GENERATOR	\$10,441.80
	CLEANED LS	\$8,764.38
I	TOTAL	\$299,881.02

	LIFT STATION #2	
REPAIR DATE	DESCRIPTION	соѕт
Apr-18 REPI	LACED ATS	\$5,081.63
Jun-18 REPLACED LP3		\$12,164.02
Jun-18 CLEANED LIFT STATION		\$2,246.24
Sep-18 REPLACED GENERATOR		\$37,950.00
May-19 CLEANED LIFT STATION		\$2,020.88
TOTA	AL .	\$57,441.89

	LIFT STATION #3	
REPAIR		
DATE	DESCRIPTION	COST
Nov-15 REP	AIRED LP1	\$5,357.65
Apr-18 REP	LACED ATS	\$5,081.63
Sep-18 REP	LACED GENERATOR	\$37,950.00
Jan-19 REP	LACED FLOODED EQUIPMENT	\$8,500.00
TOTA	AL	\$56,889.28

WATER LINE REPAIRS		1
WATER LINE REPAIRS REPAIR		Jan-18 8010 REBAWOOD - C Jan-18 20015 LEGEND OAKS - C
DATE ADDRESS	COST	Feb-18 8118 PINE GREEN - C
	-	Feb-18 8603 SUMMIT PINES - C
Jan-15 8627 PINES PLACE - C	\$4,328.75	Jan-18 8726 TIMBER VIEW - C
Jun-15 21222 ATASCOCITA PLACE - I	\$2,135.64	Mar-18 8338 ATASCOCITA LAKE WAY - C
Jun-15 PINE ECHO;PINE SHORES - C Jun-15 KINGS RIVER;ATASCOCITA SHORES - I	\$4,643.85 \$2,467.00	Apr-18 8214 SHOREGROVE - C Apr-18 8019 REBAWOOD - C
Jun-15 7803 LAKE MIST - C	\$57,350.34	Apr-18 20419 SPOONWOOD - C
Jun-15 20422 PERRYOAK - C	\$3,480.62	Apr-18 7814 TWELFTH FAIRWAY - C
Jun-15 8203 MAGNOLIA GLEN - I	\$2,861.71	May-18 8014 PINE CUP - C
Jun-15 20315 ARROW COVE - C Jun-15 PINE ECHO;PINE SHORES - I	\$3,915.68 \$3,967.68	May-18 19520 PINEHURST TRAIL - C May-18 ATASCA OAKS;FM 1960-C
Jul-15 20339 ATASCOCITA SHORES - C	\$6,434.08	Mar-18 8731 PINES PLACE - C
Jul-15 CLEANED AND OPERATED VALVES	\$10,293.06	Jun-18 20007 PINEHURST BEND - I
Mar-15 8406 ATASCOCITA LAKE WAY - C	\$2,491.30	Jun-18 8710 FM 1960
Sep-15 7903 DEATON - C	\$2,727.43	Apr-18 20503 ATASCOCITA SHORES - C
Oct-15 7710 HURST FOREST - C Oct-15 20510 SUNNY SHORES - C	\$4,325.73 \$3,199.05	Aug-18 20019 SWEETGUM FOREST - I Jul-18 8739 PINES PLACE - C
Oct-15 20206 ATASCOCITA LAKE	\$1,366.75	Aug-18 20228 SUNNY SHORES - C
Oct-15 8334 BUNKER BEND - C	\$7,911.10	Aug-18 7806 PINE GREEN - C
Oct-15 20543 ATASCOCITA SHORES - C	\$3,394.63	Aug-18 ATASCOCITA SHORES
Oct-15 8723 PINES PLACE - C Oct-15 20506 ATASCOCITA SHORES - C	\$3,747.85 \$3,661.83	Aug-18 8306 BUNKER BEND - C Aug-18 20015 LEGEN OAKS - C
Sep-15 20310 SPOONWOOD - C	\$11,368.97	Sep-18 8222 AMBER COVE - C
Oct-15 8331 LAUREL LEAF - C	\$3,068.52	Sep-18 20327 ACAPULCO COVE - C
Oct-15 6300 FM 1960 EAST	\$5,442.06	Sep-18 8203 AMBER COVE - C
Oct-15 20319 ATASCOCITA SHORES	\$9,045.70	Oct-18 8519 REBAWOOD - C
Oct-15 8022 TWELFTH FAIRWAY - C Nov-15 20407 SUNNY SHORES - C	\$12,269.95 \$2,556.33	Oct-18 20330 ATASCOCITA SHORES - I Oct-18 20320 ATSCOCITA SHORES - C
Oct-15 19523 AUTUMN CREEK - C	\$2,556.33 \$5,227.53	Jan-19 8954 SHIREVIEW - C
Oct-15 19607 AUTUMN CREEK - C	\$2,661.06	Jan-19 20526 PERRYOAK - C
Nov-15 20006 LEGEND OAK - C	\$4,049.35	Jan-19 20014 EITHGEENTH FAIRWAY - C
Nov-15 20339 ALLEGRO SHORES - C	\$4,935.76 \$6,356.40	Dec-18 18918 TOWN CENTER - C Mar-19 19511 SHOREVIEW - I
Nov-15 20014 EIGHTEENTH FAIRWAY - I Dec-15 20115 ATASCOCITA SHORES - I	\$6,256.40 \$4,903.00	Mar-19 19511 SHOREVIEW - I Mar-19 7806 BEAVER LAKE - C
Jan-16 8007 SEVENTEENTH GREEN - I	\$2,083.81	Jan-19 20515 RIVERSIDE PINES - C
Nov-15 8602 PINE SHORES - I	\$2,102.09	Mar-19 8510 PINES PLACE - C
Feb-16 20510 RIVERSIDE PINES - C	\$6,046.17	Apr-19 8343 ATASCOCITA LAKE WAY - I
Feb-16 8003 HURST FOREST - C	\$4,834.19	Apr-19 KINGS PARKWAY;FM 1960
Nov-15 20010 EIGHTEENTH FAIRWAY - I Jan-16 19511 SWEETGUM FOREST - C	\$3,280.48 \$2,225.98	May-19 8303 ACAPULCO COVE - I May-19 8346 ATASCOCITA LAKE WAY - C
Jan-16 8014 PINE CUP - I	\$2,097.78	May-19 DISTRICT AREA - METER TESTING
Dec-15 8300 FM 1960 EAST - C	\$2,444.82	Jun-19 7711 PINE CUP -C
Jan-16 8007 SEVENTEENTH GREEN - C	\$2,936.31	Jun-19 8019 SEVENTEENTH GREEN - C
Mar-16 19619 GAMBLE OAK - C	\$3,442.58 \$3,048.30	Jun-19 20007 EIGHTEENTH FAIRWAY - I
Mar-16 20315A SUNNY SHORES - C May-16 ATASCA OAKS FV - C	\$3,046.30 \$2,986.82	Jun-19 8307 LAUREL LEAF - I Jul-19 7525 FM 1960 - I
May-16 20323 ATASCOCITA SHORES - C	\$3,146.90	Jul-19 8419 PINE SHORES - C
Mar-16 20003 PINEHURST PLACE - C	\$8,421.19	Jul-19 KINGS PARKWAY FV - C
Jun-16 8202 ARROW COVE - C	\$5,925.15	Aug-19 8742 TIMBER VIEW - C
Jul-16 7807 CHERRY PLACE CT - I May-16 7815 LAKE MIST COURT - I	\$2,037.52	Sep-19 8603 PINES PLACE - C Aug-19 8514 PINES PLACE - C
Jul-16 8015 SEVENTEENTH GREEN - C	\$6,193.83 \$2,039.37	Oct-19 8026 TWEFLTH FAIRWAY - C
Jul-16 19623 AUTUMN CREEK - C	\$7,138.91	Oct-19 SUNNY SHORES - C
Jul-16 19507 AUTUMN CREEK - C	\$2,703.02	Oct-19 PINE ECHO - C
Oct-16 20347 ACAPULCO COVE - C	\$3,782.50	Oct-19 PINES PLACE - C
Sep-16 8523 PINES PLACE - C Oct-16 20103 MAGNOLIA BEND - C	\$3,078.73 \$3,567.03	Nov-19 7011 FM 1960 - C Dec-19 19514 SANDY SHORE - C
Oct-16 6725 ATASCOCITA ROAD - C	\$3,655.78	Dec-19 20914 ATASCOCITA POINT - C
Nov-16 8010 TWELFTH FAIRWAY - C	\$3,400.30	Dec-19 20123 SUNN Y SHORES - C
Nov-16 8111 PINE GREEN - C	\$2,094.02	Jan-20 8423 ATSCOCITA LAKE WAY - C
Nov-16 19918 SWEETGUM FOREST - C Nov-16 6626 FM 1960 EAST - C	\$2,748.21 \$3,515.75	Jan-20 20415 WOODSONG - I Jan-20 8727 PINES PLACE - I
Dec-16 7910 SEVENTEENTH GREEN - C	\$4,720.61	Jan-20 7503 KINGS RIVER - C
Dec-16 20331 ACAPULCO COVE - C	\$4,653.77	Jan-20 7702 PINEHURST SHADOW - C
Dec-16 20342 ALLEGRO SHORES - C	\$4,723.76	Feb-20 8015 SEVENTEENTH GREEN - C
Dec-16 7501 FM 1960 EAST - C	\$23,597.73	Feb-20 19503 ATASCOCITA SHORES - I
Feb-17 20006 LUCIA - I Mar-17 8319 LAUREL LEAF - C	\$2,046.02 \$4,390.59	Jan-20 8318 BUNKER BEND - C Dec-19 20266 IVY POINT - C
Jan-17 20266 IVY POINT - C	\$2,705.39	Jan-20 8727 PINES PLACE - C
Mar-17 20010 FAWN HOLLOW - C	\$2,341.45	Mar-20 20220 ATASCOCITA SHORES - C
Mar-17 8739 PINES PLACE - C	\$6,007.08	Mar-20 8503 PINES PLACE - c
Apr-17 19510 SUNCOVE -C	\$2,603.08	Apr-20 8114 PINE GREEN - c
May-17 20335 ACAPULCO COVE - I May-17 8323 LAUREL LEAF - C	\$2,286.13 \$3,258.79	May-20 7811 TAMARRON COURT - C May-20 19510 SWEETGUM FOREST - C
May-17 7815 Magnolia Cove Ct	\$2,803.37	May-20 19310 SWEETGOM FOREST - C
Jun-17 8735 PINES PLACE DR - C	\$3,545.23	May-20 20119 ATASCOCITA SHORES - I
Jun-17 20411 Spoonwood Dr	\$2,153.64	May-20 20080 SUNNY SHORES - C
Jul-17 REPAIRED 7 COMMERCIAL METERS	\$2,794.00	Jul-20 20246 ATASCOCITA LAKE - C
May-17 MATERIALS FOR 16 VALVES  Jul-17 INSTALLED INTERCONNECT VALVE	\$17,811.55 \$11,438.22	Aug-20 19710 SWEET FOREST - I Aug-20 21102 ATASCOCITA PINES - C
Jul-17 19611 PINE ECHO DR	\$3,661.53	Aug-20 20510 RIVERSIDE PINES - C
May-17 INSTALLED 16-INCH VALVE 7351 FM 1960	\$8,627.16	Aug-20 8007 TWELFTH FAIRWAY - C
May-17 INSTALLED 16-INCH INSTA-VALVE 72151 FM 1960	\$37,291.88	Aug-20 19298 W LAKE HOUSTON - I
Jun-17 INSTALLED 2' IRR SHORT TAP AND METER	\$3,000.00	Aug-20 20510 PERRYOAK - C
Sep-17 8323 REBAWOOD - C Sep-17 8026 SEVENTEENTH GREEN - I	\$10,216.71 \$2,266.92	Sep-20 20338 ATASCOCITA SHORES - C
Sep-17 8026 SEVENTEENTH GREEN - I Sep-17 7807 CHERRY PLACE CT - C	\$2,266.92 \$9,872.10	Sep-20 FM 1960 Sep-20 20518 FOREST STREAM - C
May-17 8619 PINES PLACE - C	\$2,353.85	Sep-20 20316 FOREST STREAM - C Sep-20 8338 BUNKER BEND - I
Oct-17 19611 PINE ECHO - C	\$7,316.28	Oct-20 19818 SWEETGUM FOREST - C
Jul-17 8300 FM 1960 METER	\$9,362.10	Oct-20 8003 SEVENTEENTH GREEN - C
Oct-17 8610 TIMBER VIEW - C	\$2,079.00 \$2,578.62	Oct-20 8002 TWELFTH FAIRWAY - I
Oct-17 8410 BUNKER BEND - C Oct-17 8030 TWELFTH FAIRWAY - C	\$2,578.62 \$3,143.95	Oct-20 8300 FM 1960 - C Oct-20 FM 1960
CO GOOD ITTEL ITTI AIRWAT - O		Nov-20 8311 ATASCOCITA LAKE - I
Nov-17 20430 PERRYOAK-C	\$8,210.09	
Dec-17 8423 REBAWOOD - C	\$8,210.09 \$4,573.32	Dec-20 20319 SPOONWOOD - I
Dec-17 8423 REBAWOOD - C Oct-17 8723 PINES PLACE - C	\$4,573.32 \$2,539.85	
Dec-17 8423 REBAWOOD - C	\$4,573.32	Dec-20 20319 SPOONWOOD - I

\$3,666.96 \$1,313.40 \$3,106.23 \$2,019.63 \$2,375.25 \$4,431.94 \$8,804.99 \$2,935.94 \$3,145.69 \$4,227.35 \$3,541.21 \$6,334.31 \$3,150.28 \$3,431.57 \$2,164.48 \$4,686.21 \$6,436.23 \$3,458.34 \$7,779.47 \$4,672.74 \$2,125.90 \$12,704.48 \$2,266.60 \$2,579.92 \$4,297.22 \$4,867.77 \$3,181.84 \$4,589.81 \$5,149.74 \$5,654.12 \$3,133.26 \$4,308.30 \$4,679.65 \$8,337.57 \$2,347.55 \$3,399.42 \$2,197.77 \$2,932.66 \$5,779.41 \$4,448.37 \$2,789.52 \$4,363.14 \$12,111.00 \$3,314.00 \$8,023.69 \$2,741.94 \$2,899.79 \$2,832.29 \$5,084.61 \$2,641.50 \$10,641.36 \$5,173.78 \$4,298.80 \$4,164.82 \$2,476.59 \$2,893.00 \$27,052.51 \$8,828.37 \$3,340.57 \$4,932.70 \$4,088.15 \$3,494.87 \$2,375.39 \$4,031.01 \$3,475.19 \$5,211.67 \$8,899.16 \$3,740.17 \$3,834.88 \$3,246.32 \$5,074.19 \$2,887.00 \$3,289.96 \$3,466.05 \$8,874.93 \$3,317.36 \$2,152.24 \$3,768.72 \$3,083.68 \$3,052.98 \$3,219.16 \$3,048.76 \$2,261.27 \$3,812.63 \$3,330,52 \$2,237.24 \$9,314.38 \$5,203.91 \$9,852.50 \$2,255.06 \$4,106.41 \$4,457.91 \$2,493.66 \$2,290.03 \$18,984.35 \$3,494.13 \$2,915.18 \$2,994.38 \$961,314.2

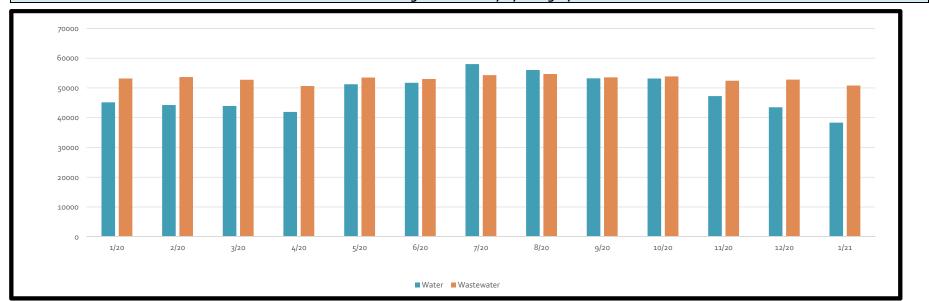
	SEWER LINE REPAIRS	
REPAIR	OLWER LINE REI AIRO	
DATE	ADDRESS	COST
	IRWAY ISLAND - C	\$2,860.00
	VEETGUM FOREST - C	\$4,083.24
Jun-15 7803 LAK		\$3,085.06
	DURSE STORM LINE	\$9,459.68
	LEGRO SHORES - C	\$5,720.32
Nov-15 20511 PE		\$3,025.00
Oct-15 8307 REE		\$8,307.75
Nov-15 8218 AMI	BER COVE - I BHTEENTH FAIRWAY - C	\$2,731.44
	SHTEENTH FAIRWAY - C SHTEENTH FAIRWAY - C	\$37,580.54 \$3,200.86
Jun-16 LIFT STA		\$3,200.66 \$2,453.93
	SED 18" CHECK VALVE	\$2,453.95 \$14,522.39
Jun-16 8307 REE		\$3,090.52
Jul-16 7907 PIN		\$2,223.16
Jul-16 GIS Surve		\$5,780.00
Aug-16 GIS Surve		\$7,760.00
Sep-16 GIS Surve		\$2,760.00
Jan-17 8314 BUN		\$3,502.40
Jan-17 20303 SF	OONWOOD - C	\$2,626,80
Feb-17 19706 FA	IRWAY ISLAND - C	\$4,876.66
Mar-17 20303 SF	OONWOOD - I	\$2,531.21
Feb-17 8314 BUN	IKER BEND - C	\$2,750.00
Feb-17 20102 AT	ASCOCITA SHORES - C	\$2,750.00
May-17 20303 SF	OONWOOD - C	\$2,026.20
Aug-17 21219 KI	NGS RIVER POINT	\$6,100.00
	NGS RIVER POINT	\$4,535.54
Dec-17 8318 BUN		\$38,222.12
May-18 8731 PIN		\$9,578.17
Aug-18 8743 PIN		\$5,679.03
Jan-19 SUNNY S		\$7,579.12
. ,	NGS RIVER POINT	\$8,863.25
	SHORES;COUNTRY CLUB	\$59,876.30
Jun-19 COUNTR		\$6,291.90
	H FAIRWAY;FAIRWAY ISLAND	\$4,988.50
	FAREA - TV STORM LINES ES PLACE - SEWER MAIN	\$3,834.36
Nov-19 7927 FM		\$68,934.42 \$4,380.77
Oct-20 8338 BUN		\$4,360.77 \$2.735.15
Dec-20 8006 FM		\$2,735.15 \$3.698.90
Jan-21 8415 PIN		\$4,245.43
Jan-21 20402 PE		\$4,245.45 \$4,371.31
TOTAL		\$383,621.43



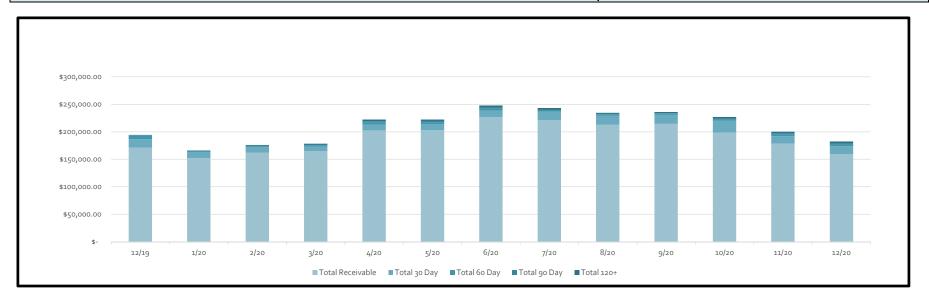
## **Billing Summary**

Description	Jan-20	Jan-21
Number of Accounts Billed	1924	1927
Avg Water Use for Accounts Billed in gallons	10,329	9,307
Total Billed	\$ 156,790	\$ 151,796
Total Aged Receivables	\$ (4,707)	\$ 7 <b>,</b> 276
Total Receivables	\$ 152,083	\$ 159 <b>,</b> 072

## 12 Billing Month History by Category



## 12 Month Accounts Receivable and Collections Report



Date	Total Receivable	Total 30 Day	Total 6o Day	Total 90 Day	Total 120+
12/19	\$ 171,123.87	\$ 15,326.79	\$ 6,626.62	\$ 687.66	\$ 591.84
1/20	\$ 152,083.04	\$ 10,418.05	\$ 1,211.42	\$ 1,504.27	\$ 821.87
2/20	\$ 162,413.62	\$ 9,932.71	\$ 1,627.97	\$ 578.50	\$ 1,537.97
3/20	\$ 164,854.93	\$ 7,819.59	\$ 3,106.30	\$ 1,010.12	\$ 1,589.80
4/20	\$ 202,578.21	\$ 10,531.23	\$ 4,361.57	\$ 1,990.55	\$ 2,929.71
5/20	\$ 203,121.81	\$ 10,299.91	\$ 3,945.39	\$ 2,185.43	\$ 2,618.70
6/20	\$ 227,074.38	\$ 11,241.04	\$ 3,409.20	\$ 2,165.18	\$ 4,141.46
7/20	\$ 221,037.95	\$ 15,597.87	\$ 1,976.30	\$ 1,251.60	\$ 3,328.31
8/20	\$ 212,759.45	\$ 16,326.18	\$ 2,814.70	\$ 667.73	\$ 2,021.19
9/20	\$ 214,451.10	\$ 16,301.68	\$ 2,094.87	\$ 1,081.55	\$ 2,124.34
10/20	\$ 198,506.68	\$ 21,431.04	\$ 3,173.50	\$ 1,185.43	\$ 2,693.59
11/20	\$ 178,479.40	\$ 13,591.84	\$ 3,645.01	\$ 1,621.40	\$ 2,940.67
12/20	\$ 159,072.11	\$ 14,742.33	\$ 2,917.17	\$ 2,216.63	\$ 3,496.98

Board Consideration to Write Off Board Consideration Collections	\$0.60 \$67.04	2/6/2021 2/6/2021
Delinquent Letters Mailed	73	1/11/2021
Delinquent Tags Hung	16	1/27/2021
Disconnects for Non Payment	7	2/1/2021



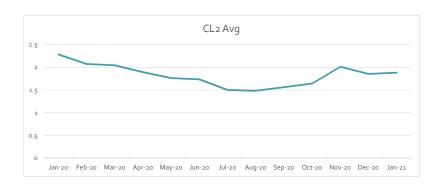
#### Water Production and Quality

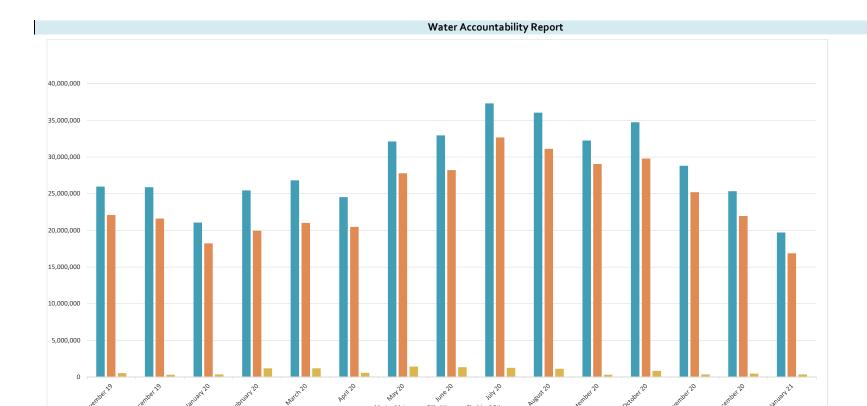
#### Water Quality Report - Disinfection Monitoring

**Current Annual Avg** 

1.82

Date	CL <sub>2</sub> Avg
Jan-20	2.28
Feb-20	2.07
Mar-20	2.04
Apr-20	1.89
May-20	1.76
Jun-20	1.73
Jul-20	1.5
Aug-20	1.48
Sep-20	1.56
Oct-20	1.64
Nov-20	2.01
Dec-20	1.85
Jan-21	1.88





## Water Accountability Report Historical

						,		
Month	Read Date	Number of Connections	Master Meters	Billed Use	Flushing/ Other	Gal.s Loss (-)	Accounted For %	Annual Running Avg
Nov-19	11/25/19	1940	25,973,000	22,086,000	536,280	4,423,280	87%	
Dec-19	12/26/19	1941	25,874,000	21,610,000	302,800	4,566,800	85%	
Jan-20	1/24/20	1941	21,056,000	18,231,000	365,600	3,190,600	88%	
Feb-20	2/25/20	1941	25,457,000	19,938,000	1,192,800	6,711,800	83%	
Mar-20	3/26/20	1942	26,814,000	21,018,000	1,182,250	6,978,250	83%	
Apr-20	4/24/20	1942	24,527,000	20,481,000	574,600	4,620,600	86%	
May-20	5/27/20	1943	32,118,000	27,778,000	1,424,145	5,764,145	91%	
Jun-20	6/25/20	1944	32,954,000	28,214,000	1,342,000	6,082,000	90%	
Jul-20	7/24/20	1944	37,312,000	32,659,000	1,258,500	5,911,500	91%	
Aug-20	8/25/20	1943	36,043,000	31,124,000	1,117,600	6,036,600	89%	
Sep-20	9/25/20	1944	32,264,000	29,052,000	306,000	3,518,000	91%	
Oct-20	10/27/20	1945	34,748,000	29,778,000	829,200	5,799,200	88%	
Nov-20	11/25/20	1946	28,806,000	25,215,000	354,750	3,945,750	89%	
Dec-20	12/29/20	1945	25,328,000	21,950,000	472,500	3,850,500	89%	
Jan-21	1/27/21	1945	19,717,000	16,864,000	358,500	3,211,500	87%	

<sup>\*</sup>Mics Leaks caused by contractors

<sup>\*</sup>Interconnect open with HC151 by contractor

<sup>\*</sup>FV leak on FM 1960

16 Feb 2021 08:35:58AM CST

Go Green! Think before you print.

DISTRICT: HARRIS COUNTY MUD 132

INVOICE NO. 1132086 - DETAIL

INVOICE DATE: 2/8/2021

Work Type / Sub Category	Date Complete	WO Number	Address	Task Details	Equipment Costs	Labor Costs	Materials/Other Service Costs	Sales Tax Total	Total Costs	B/0
Administrative										
Administrative Services										
	1/19/2021	2446398	HC132 District Area	Miscellaneous Compliance Duties Performed for a District;	\$0.00	\$59.84	\$0.00	\$0.00	\$59.84	Ν
	1/19/2021	2446431	HC132 District Area	Miscellaneous Compliance Duties Performed for a District;	\$0.00	\$59.84	\$0.00	\$0.00	\$59.84	١
	1/28/2021	2458264	HC132 District Area	Miscellaneous Compliance Duties Performed for a District;	\$0.00	\$28.68	\$0.00	\$0.00	\$28.68	١
				Administrative Services Total	\$0.00	\$148.36	\$0.00	\$0.00	\$148.36	
				AD Total	\$0.00	\$148.36	\$0.00	\$0.00	\$148.36	
Maintenance, Lift										
LS1										
General Maintenance & Repairs										
	1/4/2021	2434715	8411 Fm 1960 Rd E	Investigate a Problem at a Lift Station; pumps airlocked	\$16.00	\$82.10	\$0.21	\$0.00	\$98.31	ı
	1/5/2021	2435967	8411 Fm 1960 Rd E	Investigate a Problem at a Lift Station; Backwash pumps	\$8.00	\$44.96	\$0.65	\$0.00	\$53.61	
	1/6/2021	2437064	8411 Fm 1960 Rd E	Investigate a Problem at a Lift Station; Investigate high level alarm.	\$80.00	\$534.71	\$0.65	\$0.00	\$615.36	
	1/8/2021	2439610	8411 Fm 1960 Rd E	Investigate a Problem at a Lift Station; install confined space signs	\$16.00	\$32.84	\$0.21	\$0.00	\$49.05	1
	1/13/2021	2443168	8411 Fm 1960 Rd E	Investigate a Problem at a Lift Station; back wash pumps	\$24.00	\$73.89	\$0.21	\$0.00	\$98.10	
	1/14/2021	2444164	8411 Fm 1960 Rd E	Investigate a Problem at a Lift Station; back wash lift pumps	\$16.00	\$32.84	\$0.21	\$0.00	\$49.05	
	1/15/2021	2446083	8411 Fm 1960 Rd E	Investigate a Problem at a Lift Station; pump vibrating	\$24.00	\$49.26	\$0.21	\$0.00	\$73.47	
	1/19/2021	2447642	8411 Fm 1960 Rd E	Investigate a Problem at a Lift Station; lift pump vibrations	\$32.00	\$98.52	\$0.21	\$0.00	\$130.73	
	1/20/2021	2448846	8411 Fm 1960 Rd E	Investigate a Problem at a Lift Station; auto-dialer call out	\$32.00	\$65.68	\$0.21	\$0.00	\$97.89	
	1/22/2021	2452083	8411 Fm 1960 Rd E	Cleaning at a Lift Station; clean up trash	\$32.00	\$65.68	\$0.21	\$0.00	\$97.89	
	1/25/2021	2453697	8411 Fm 1960 Rd E	Investigate a Problem at a Lift Station; - excessive run time	\$16.00	\$82.10	\$0.21	\$0.00	\$98.31	
	1/28/2021	2457988	8411 Fm 1960 Rd E	Investigate a Problem at a Lift Station; pumps airlocked	\$8.00	\$32.84	\$0.65	\$0.00	\$41.49	
	1/29/2021	2457990	8411 Fm 1960 Rd E	Investigate a Problem at a Lift Station; auto-dialer call out	\$40.00	\$246.30	\$0.65	\$0.00	\$286.95	
				General Maintenance & Repairs Total	\$344.00	\$1,441.72	\$4.51	\$0.00	\$1,790.23	
Maintenance										
	11/12/2020	2416660	8411 Fm 1960	Cellular Communications Monthly	\$0.00	\$0.00	\$200.00	\$0.00	\$200.00	

Service Fee; Sched#: 4673 SchedType: ELEC DateSched:

12/01/20

Rd E

16 Feb 2021 08:35:58AM CST

Go Green! Think before you print.

DISTRICT: HARRIS COUNTY MUD 132

INVOICE NO. 1132086 - DETAIL

Work Type / Sub	Date	WO	Address	Task Details	Equipment	Labor	Materials/Other	Sales Tax	Total Costs	B/C
Category	Complete	Number			Costs	Costs	Service Costs	Total		
	1/4/2021	2434025	8411 Fm 1960 Rd E	General Repair of a Lift Station Asset; Check LS control LS in high level	\$64.00	\$269.35	\$6.92	\$0.00	\$340.27	N
	1/7/2021	2437420	8411 Fm 1960 Rd E	General Repair of a Lift Station Asset; Clean lift pump 1 check valve	\$165.00	\$373.82	\$6.54	\$0.00	\$545.36	N
	1/6/2021	2437527	8411 Fm 1960 Rd E	General Repair of a Lift Station Asset; Check out high level call out	\$64.00	\$423.32	\$0.00	\$0.00	\$487.32	N
	1/20/2021	2444508	8411 Fm 1960 Rd E	General Repair of a Lift Station Asset; Rental generator for LS #1	\$0.00	\$0.00	\$9,026.56	\$0.00	\$9,026.56	N
	1/27/2021	2457008	8411 Fm 1960 Rd E	General Repair of a Lift Station Asset; Reinstall mixer 2	\$165.00	\$423.50	\$3.65	\$0.00	\$592.14	N
	1/28/2021	2458217	8411 Fm 1960 Rd E	General Repair of a Lift Station Asset; wire up and test mixer pump#2	\$144.00	\$629.48	\$0.00	\$0.00	\$773.48	N
				Maintenance Total	\$602.00	\$2,119.46	\$9,243.66	\$0.00	\$11,965.12	
Predictive Maintenance										
	1/22/2021	2432934	8411 Fm 1960 Rd E	One Month Generator Load Test PM (Mechanical) must verify work type; Sched#: 7308 SchedType: ELEC DateSched: 01/04/21	\$32.00	\$85.58	\$0.00	\$0.00	\$117.58	N
				Predictive Maintenance Total	\$32.00	\$85.58	\$0.00	\$0.00	\$117.58	
				LS1 Total	\$978.00	\$3,646.76	\$9,248.16	\$0.00	\$13,872.92	
LS2										
Predictive Maintenance										
	1/8/2021	2432935	7603 Kings River Pt	One Month Generator Load Test PM (Mechanical) must verify work type; Sched#: 7309 SchedType: ELEC DateSched: 01/04/21	\$48.00	\$128.37	\$0.00	\$0.00	\$176.37	N
				Predictive Maintenance Total	\$48.00	\$128.37	\$0.00	\$0.00	\$176.37	
				LS2 Total	\$48.00	\$128.37	\$0.00	\$0.00	\$176.37	
LS3										
Predictive Maintenance										
	1/8/2021	2432936	21310 Atascocita Point Dr	One Month Generator Load Test PM (Mechanical) must verify work type; Sched#: 7310 SchedType: ELEC DateSched: 01/04/21	\$48.00	\$128.37	\$0.00	\$0.00	\$176.37	N
				Predictive Maintenance Total	\$48.00	\$128.37	\$0.00	\$0.00	\$176.37	
				LS3 Total	\$48.00	\$128.37	\$0.00	\$0.00	\$176.37	
				LS Total	\$1,074.00	\$3,903.50	\$9,248.16	\$0.00	\$14,225.66	
Maintenance, Sewer										
General Maintenance & Repairs										

16 Feb 2021 08:35:58AM CST

Go Green! Think before you print.

DISTRICT: HARRIS COUNTY MUD 132

INVOICE NO. 1132086 - DETAIL

Work Type / Sub Category	Date Complete	WO Number	Address	Task Details	Equipment Costs	Labor Costs	Materials/Other Service Costs	Sales Tax Total	<b>Total Costs</b>	B/C
outogory	1/4/2021	2434502	20402 Perryoak Dr	Investigate a Sewer System Problem; investigate with plumber televise line found break in main sewer line	\$24.00	\$95.94	\$0.21	\$0.00	\$120.15	N
	1/5/2021	2436356	HC132 District Area	Meet and/or Assist Consultants or Contractors at a Sewer System; meet board	\$16.00	\$75.49	\$0.65	\$0.00	\$92.14	N
	1/12/2021	2441258	8231 Lake Shore Villa Dr	Investigate a Sewer System Problem; sink hole near address	\$4.00	\$11.64	\$0.21	\$0.00	\$15.85	N
	1/15/2021	2444748	8211 Rebawood Dr	Investigate a Sewer System Problem; sewer backup	\$104.00	\$403.77	\$0.21	\$0.00	\$507.98	N
	1/18/2021	2445731	8415 Pines Place Dr	Investigate a Sewer System Problem; customer having backup in her backyard	\$40.00	\$190.97	\$0.21	\$0.00	\$231.18	N
	1/4/2021	2450813	HC132 District Area	Investigate a Sewer System Problem;	\$40.00	\$174.60	\$7.73	\$0.00	\$222.33	N
	1/25/2021	2452762	HC132 District Area	Relocate, Repair, Replace or Recondition Sewer System Asset; Depart	\$32.00	\$100.45	\$0.21	\$0.00	\$132.66	N
	1/25/2021	2453700	HC132 District Area	Relocate, Repair, Replace or Recondition Sewer System Asset; Pinehurst trail & 18th fairway Investigated a manhole lid needs to be replaced due to crack	\$8.00	\$23.28	\$0.21	\$0.00	\$31.49	N
	1/26/2021	2455523	20220 Atascocita Shores Dr	Investigate a Sewer System Problem; Ran a dye test and found no signs of dye in either sewer or gutter, will return the next day and see	\$8.00	\$23.28	\$11.38	\$0.00	\$42.66	N
	1/26/2021	2455533	19707 Pinehurst Trail Dr	Relocate, Repair, Replace or Recondition Sewer System Asset; Cleaned around manhole	\$4.00	\$11.64	\$0.65	\$0.00	\$16.29	N
	1/26/2021	2455535	8015 17th Green Dr	Relocate, Repair, Replace or Recondition Sewer System Asset; Cleaned around manhole	\$4.00	\$17.46	\$0.65	\$0.00	\$22.11	N
	1/27/2021	2456610	20007 18th Fairway Dr	Relocate, Repair, Replace or Recondition Sewer System Asset; Cleaned around manhole	\$4.00	\$11.64	\$0.65	\$0.00	\$16.29	N
	1/27/2021	2456613	19907 Sweetgum Forest Dr	Relocate, Repair, Replace or Recondition Sewer System Asset; Cleaned around manhole	\$4.00	\$11.64	\$0.65	\$0.00	\$16.29	N
	1/28/2021	2457788	20218 Atascocita Shores Dr	Investigate a Sewer System Problem; ran a dye test while inv sinkhole, met p with Tony and watch for a green dye to appear into manhole which it never showed, checked different manholes just to make sure that none of them had green dye in them	\$48.00	\$183.07	\$12.03	\$0.00	\$243.10	N
				General Maintenance & Repairs Total	\$340.00	\$1,334.87	\$35.68	\$0.00	\$1,710.55	

**DISTRICT: HARRIS COUNTY MUD 132** 

INVOICE NO. 1132086 - DETAIL

INVOICE DATE: 2/8/2021

Work Type / Sub	Date	WO	Address	Task Details	Equipment	Labor	Materials/Other	Sales Tax	<b>Total Costs</b>	B/C
Category Grease Trap	Complete	Number			Costs	Costs	Service Costs	Total		
Inspections										
	1/28/2021	2454618	8502 Fm 1960 E	Grease Trap Installation & Inspections - Commercial;	\$0.00	\$0.00	\$135.00	\$0.00	\$135.00	Z
				Grease Trap Inspections Total	\$0.00	\$0.00	\$135.00	\$0.00	\$135.00	
Other Maintenance										
	1/15/2021	2446171	HC132 District Area	Sewer System Main Line Cleaning; Jet s/s line to clear blockage and clean manhole overflow	\$2,336.50	\$1,876.47	\$32.46	\$0.00	\$4,245.43	N
				Other Maintenance Total	\$2,336.50	\$1,876.47	\$32.46	\$0.00	\$4,245.43	
Subcontract Services										
	12/31/2020	2439176	8006 Fm 1960 E	Purchase Subcontracted Services for Sewer System Asset;	\$0.00	\$0.00	\$3,698.90	\$0.00	\$3,698.90	N
	12/31/2020	2439203	7903 Pine Green Ln	Purchase Subcontracted Services for Sewer System Asset;	\$0.00	\$0.00	\$1,769.27	\$0.00	\$1,769.27	N
	12/31/2020	2439205	HC132 District Area	Purchase Subcontracted Services for Sewer System Asset; 1960 at Pine Hurst	\$0.00	\$0.00	\$1,593.52	\$0.00	\$1,593.52	N
				Subcontract Services Total	\$0.00	\$0.00	\$7,061.69	\$0.00	\$7,061.69	
				MS Total	\$2,676.50	\$3,211.34	\$7,264.83	\$0.00	\$13,152.67	
Maintenance, Water										
Construction										
Maintenance	4 /5 /000 4	0.405050	20112		<b>**</b> 40.4.00	<b>**</b> 450 40	0.101.00	<b>*</b> ***********************************	<b>***</b>	
	1/5/2021	2435050	20110 Atascocita Lake Dr	Repair, Replace, Adjust, Recondition a Water System Asset; Locate tap then relocate tap	\$1,404.00	\$1,458.49	\$131.89	\$0.00	\$2,994.38	N
				Construction Maintenance Total	\$1,404.00	\$1,458.49	\$131.89	\$0.00	\$2,994.38	
CSI Inspections										
	1/28/2021	2454614	8502 Fm 1960 E	Customer Service Inspection - Fixture - Commercial; Customer Service Inspection with Health Form	\$0.00	\$0.00	\$300.00	\$0.00	\$300.00	N
				CSI Inspections Total	\$0.00	\$0.00	\$300.00	\$0.00	\$300.00	
General Maintenance & Repairs										
·	1/22/2021	2138919	8338 Atascocita Lake Way	Replace Water Meter (damaged, stuck, broken dial, lid,etc.); Replace stuck meter	\$4.00	\$17.46	\$0.21	\$0.00	\$21.67	N
	11/23/2020	2403105	7351 Fm 1960 E	Customer Move In - Read Meter, Reconnect or Turn On Service; REINSTALL MTR T-ON NEW SERVICE	\$0.00	\$0.00	\$25.00	\$0.00	\$25.00	N
	1/4/2021	2433696	19706 Hurst Wood Dr	Customer Move Out - Read Meter, Disconnect or Turn Off Service;	\$0.00	\$0.00	\$25.00	\$0.00	\$25.00	N
	1/4/2021	2433787	19706 Hurst Wood Dr	Customer Move In - Read Meter, Reconnect or Turn On Service;	\$0.00	\$0.00	\$25.00	\$0.00	\$25.00	N

16 Feb 2021 08:35:58AM CST Go Green! Think before you print.

16 Feb 2021 08:35:58AM CST

Go Green! Think before you print.

DISTRICT: HARRIS COUNTY MUD 132

INVOICE NO. 1132086 - DETAIL

Work Type / Sub Category	Date Complete	WO Number	Address	Task Details	Equipment Costs	Labor Costs	Materials/Other Service Costs	Sales Tax Total	<b>Total Costs</b>	B/C
	12/31/2020	2433920	20803 Atascocita Shores Dr	Repair, Replace or Adjust a Water Meter Box Assembly; replace broken meter box	\$16.00	\$46.56	\$18.91	\$0.00	\$81.47	N
	1/4/2021	2434399	8223 Shoregrove Dr	Investigate Water System Leak; inv leak. customer adv his leak is fixed.	\$8.00	\$23.28	\$0.21	\$0.00	\$31.49	N
	1/4/2021	2434582	20110 Atascocita Lake Dr	Flushing of a Water System; Flushed to improve water quality	\$16.00	\$50.92	\$0.21	\$0.00	\$67.13	N
	1/5/2021	2435018	8026 17th Green Dr	Customer Move Out - Read Meter, Disconnect or Turn Off Service;	\$0.00	\$0.00	\$25.00	\$0.00	\$25.00	N
	1/19/2021	2435245	20015 Atasca Villas Dr	Check for Illegal Usage, If Water is On (Must create a separate "New" Linked WO to remove water meter); CHECK BEACON FOR ILLEGAL USAGE	\$0.00	\$12.61	\$0.00	\$0.00	\$12.61	N
	1/5/2021	2435401	20111 Sunny Shores Dr	Customer Move In - Read Meter, Reconnect or Turn On Service;	\$0.00	\$0.00	\$25.00	\$0.00	\$25.00	N
	1/6/2021	2435942	8318 Rebawood Dr	Turn On Water Service After Disconnect for Non Payment; PLEASE RECONNECT SERVICE 01/06	\$0.00	\$0.00	\$25.00	\$0.00	\$25.00	N
	1/6/2021	2436100	8323 Rebawood Dr	Read Meter, Check For Leaks, Customer Requested; check for leak, test accuracy, tag door, email in results	\$4.00	\$11.64	\$0.89	\$0.00	\$16.53	N
	1/5/2021	2436122	8318 Laurel Leaf Ln	Read Meter Only - Misread, High, Low, Reverse - From Billing Department; Read mtr and sent results to tony	\$4.00	\$11.64	\$0.65	\$0.00	\$16.29	N
	1/5/2021	2436353	HC132 District Area	Meet and/or Assist Consultants or Contractors at a Water System; meet board	\$24.00	\$113.23	\$0.65	\$0.00	\$137.88	N
	1/6/2021	2436543	8026 17th Green Dr	No Water Call, Investigate Problem; bill paid turned off in error	\$4.00	\$11.64	\$0.65	\$0.00	\$16.29	N
	1/6/2021	2437082	HC132 District Area	Hang Tags in District Area (Delinquent, NSF, customer service notice, boil water notices (active & resend), VWU); hung tags	\$32.00	\$93.12	\$2.50	\$0.00	\$127.62	N
	1/7/2021	2437687	20247 Atascocita Shores Dr	Investigate Water System Leak; leak street	\$8.00	\$23.28	\$0.21	\$0.00	\$31.49	N
	1/7/2021	2437866	20427 Perryoak Dr	Investigate Water System Leak; leak meter box	\$4.00	\$11.64	\$0.21	\$0.00	\$15.85	N
	1/7/2021	2437989		Repair, Replace or Adjust a Water Meter Box Assembly; Replace damaged meter box	\$4.00	\$12.56	\$20.01	\$0.00	\$36.57	N
	1/7/2021	2438143	20431 Perryoak Dr	Relocate, Repair, Replace or Recondition Water System Asset; Replace damaged meter coupling	\$16.00	\$50.23	\$8.17	\$0.00	\$74.40	N
	1/8/2021	2438485	20506 Atascocita Shores Dr	Customer Move Out - Read Meter, Disconnect or Turn Off Service;	\$0.00	\$0.00	\$25.00	\$0.00	\$25.00	N

16 Feb 2021 08:35:58AM CST

**DISTRICT: HARRIS COUNTY MUD 132** 

INVOICE DATE: 2/8/2021

Go Green! Think before you print. INVOICE NO. 1132086 - DETAIL

Work Type / Sub Category	Date Complete	WO Number	Address	Task Details	Equipment Costs	Labor Costs	Materials/Other Service Costs	Sales Tax Total	<b>Total Costs</b>	B/C
Juliagaly	1/8/2021	2438514	20506 Atascocita Shores Dr	Customer Move In - Read Meter, Reconnect or Turn On Service;	\$0.00	\$0.00	\$25.00	\$0.00	\$25.00	N
	1/7/2021	2438553	20427 Perryoak Dr	Relocate, Repair, Replace or Recondition Water System Asset; dug a meter box and cur poly to repair the leak with a union connected meter back with gaskets make contract with customer	\$16.00	\$46.56	\$19.17	\$0.00	\$81.73	Z
	1/9/2021	2439309	8322 Rebawood Dr	Investigate a Water System Problem; house vacant but meter registering usage when customer checked site	\$36.00	\$169.51	\$0.42	\$0.00	\$205.93	N
	1/11/2021	2439650	7915 12th Fairway Ln	Read Meter, Check For Leaks, Customer Requested; check for leak, test acuracy, tag door, email in reading	\$4.00	\$11.64	\$0.44	\$0.00	\$16.08	N
	1/11/2021	2439668	7811 Tamarron Ct	Customer Move Out - Read Meter, Disconnect or Turn Off Service;	\$0.00	\$0.00	\$25.00	\$0.00	\$25.00	N
	1/11/2021	2439722	7811 Tamarron Ct	Customer Move In - Read Meter, Reconnect or Turn On Service;	\$0.00	\$0.00	\$25.00	\$0.00	\$25.00	Z
	1/11/2021	2440576	HC132 District Area	Flushing of a Water System; Monthly flushing	\$48.00	\$163.24	\$0.21	\$0.00	\$211.45	Z
	1/11/2021	2440671	20110 Atascocita Lake Dr	Flushing of a Water System; Flushed to improve water quality	\$20.00	\$63.66	\$0.21	\$0.00	\$83.87	N
	1/12/2021	2440764	HC132 District Area	Remove Water Meter (Vacant With Usage) - Multi Day WO - See Bulk Accounts for list of Addresses;	\$0.00	\$0.00	\$200.00	\$0.00	\$200.00	N
	1/12/2021	2440801	7063 Fm 1960 E	Turn Off, Disconnect Water Service for Non Payment - Vacant With Usage, NSF Returned Check, or Delinquent List - From Billing Department; DLQ	\$0.00	\$0.00	\$25.00	\$0.00	\$25.00	N
	1/12/2021	2440860	8606 Pines Place Dr	Read Meter, Check For Leaks, Customer Requested; please meter for leak and reread meter tag door with results	\$4.00	\$11.64	\$0.44	\$0.00	\$16.08	N
	1/12/2021	2441269	19918 Sweetgum Forest Dr	Investigate Water System Leak; leak meter box	\$12.00	\$37.67	\$0.21	\$0.00	\$49.88	N
	1/12/2021	2441352	8415 Rebawood Dr	Investigate Water System Leak; lawnmower ran over meter box, investigate for leak	\$16.00	\$50.23	\$0.21	\$0.00	\$66.44	N
	1/12/2021	2441738	7063 Fm 1960 E	Customer Move In - Read Meter, Reconnect or Turn On Service;	\$0.00	\$0.00	\$25.00	\$0.00	\$25.00	N
	1/13/2021	2442257	20327 Acapulco Cove Dr	Investigate Water System Leak; leak in yard	\$48.00	\$145.14	\$0.42	\$0.00	\$193.56	N
	1/13/2021	2442910	HC132 District Area	Flushing of a Water System; monthly flushing	\$40.00	\$138.12	\$0.21	\$0.00	\$178.33	N
	1/13/2021	2442911	8503 Pinehurst Grove Ct	Investigate Water System Leak; leak at yard	\$44.00	\$207.18	\$0.21	\$0.00	\$251.39	N

16 Feb 2021 08:35:58AM CST

DISTRICT: HARRIS COUNTY MUD 132 Go Green! Think before you print.

INVOICE NO. 1132086 - DETAIL

Work Type / Sub	Date	WO	Address	Task Details	Equipment	Labor	Materials/Other	Sales Tax	<b>Total Costs</b>	B/C
Category	1/13/2021	Number 2443161	7803 Shelton Shadows Ct	Replace, Adjust or Reset a Water Meter Box Lid; replaced broken meter box lid	\$4.00	\$11.64	Service Costs \$10.05	**Total	\$25.69	N
	1/14/2021	2443519	20719 Atascocita Shores Dr	No Water Call, Investigate Problem;	\$8.00	\$23.28	\$0.21	\$0.00	\$31.49	N
	1/14/2021	2443616	20220 Atascocita Shores Dr	Investigate Water System Leak; cci reporting water in front of this property	\$32.00	\$96.79	\$0.42	\$0.00	\$129.21	Z
	1/14/2021	2443629	7351 Fm 1960 E	Customer Move Out - Read Meter, Disconnect or Turn Off Service; cs email request	\$0.00	\$0.00	\$25.00	\$0.00	\$25.00	N
	1/14/2021	2444063	8722 Summit Pines Dr	Repair, Replace or Adjust a Water Meter Box Assembly; Replaced broken meter box	\$16.00	\$46.56	\$20.01	\$0.00	\$82.57	N
	1/14/2021	2444064	20719 Atascocita Shores Dr	Reinstall Water Meter; Reinstalled meter with gaskets flushed house hung tag	\$0.00	\$0.00	\$50.00	\$0.00	\$50.00	N
	1/15/2021	2444100	8511 Pines Place Dr	Read Meter, Check For Leaks, Customer Requested; Please check meter for read and tag door with read AND BROWN WATER	\$8.00	\$23.28	\$0.44	\$0.00	\$31.72	N
	1/15/2021	2444110	8627 Pines Place Dr	Customer Move Out - Read Meter, Disconnect or Turn Off Service;	\$0.00	\$0.00	\$25.00	\$0.00	\$25.00	N
	1/15/2021	2444111	18823 Atasca Oaks Dr	Customer Move Out - Read Meter, Disconnect or Turn Off Service;	\$0.00	\$0.00	\$25.00	·	\$25.00	
	1/15/2021	2444146	18823 Atasca Oaks Dr	Customer Move In - Read Meter, Reconnect or Turn On Service;	\$0.00	\$0.00	\$25.00	\$0.00	\$25.00	N
	1/15/2021	2444698	20015 Atasca Villas Dr	Reinstall Water Meter; cs email request	\$0.00	\$0.00	\$50.00		\$50.00	N
	1/15/2021	2445046	HC132 District Area	Flushing of a Water System; Monthly flushing	\$12.00	\$37.67	\$0.21	\$0.00	\$49.88	Ν
	1/15/2021	2445050	20015 Atasca Villas Dr	Relocate, Repair, Replace or Recondition Water System Asset; Leak at meter	\$16.00	\$50.23	\$38.16	\$0.00	\$104.39	N
	1/14/2021	2445054	20011 Lucia Ln	Repair, Replace or Adjust a Water Meter Box Assembly; Replace damaged meter box	\$12.00	\$37.67	\$20.01	\$0.00	\$69.68	N
	1/15/2021	2445056	8011 W Club Point Dr	Repair, Replace or Adjust a Water Meter Box Assembly; Replace damaged meter box	\$8.00	\$25.11	\$20.01	\$0.00	\$53.12	N
	1/15/2021	2445058	8307 Rebawood Dr	Investigate Water System Leak; Leak coming from yard	\$8.00	\$37.67	\$0.21	\$0.00	\$45.88	N
	1/19/2021	2445481	7811 Beaver Lake Ct	Investigate Water System Leak; check for leak in yard	\$16.00	\$46.56	\$0.21	\$0.00	\$62.77	N
	1/19/2021	2445646	7814 Hurst Forest Dr	Investigate Water System Leak; leak at meter	\$24.00	\$76.39	\$0.21	·	\$100.60	N
	1/20/2021	2447110	20323 Acapulco Cove Dr	Investigate Water System Leak; leak meter box non emergency	\$12.00	\$34.92	\$0.21	\$0.00	\$47.13	N
	1/19/2021	2447171	20110 Atascocita Lake Dr	Flushing of a Water System; Flushed area for better water quality	\$16.00	\$50.92	\$0.21	\$0.00	\$67.13	N

16 Feb 2021 08:35:58AM CST

Go Green! Think before you print.

DISTRICT: HARRIS COUNTY MUD 132

INVOICE NO. 1132086 - DETAIL

Work Type / Sub Category	Date Complete	WO Number	Address	Task Details	Equipment Costs	Labor Costs	Materials/Other Service Costs	Sales Tax Total	<b>Total Costs</b>	B/C
- January	1/20/2021	2447573	20102 Atascocita Shores Dr	Customer Move Out - Read Meter, Disconnect or Turn Off Service;	\$0.00	\$0.00	\$25.00		\$25.00	N
	1/20/2021	2448301	20102 Atascocita Shores Dr	Customer Move In - Read Meter, Reconnect or Turn On Service;	\$0.00	\$0.00	\$25.00	\$0.00	\$25.00	N
	1/20/2021	2448736	HC132 District Area	Meet and/or Assist Consultants or Contractors at a Water System; Went to all apartments in 132	\$24.00	\$76.39	\$0.21	\$0.00	\$100.60	N
	1/21/2021	2448817	8007 17th Green Dr	Investigate Water System Leak; leak on side of home	\$8.00	\$23.28	\$0.21	\$0.00	\$31.49	N
	1/21/2021	2449272	8230 Lake Shore Villa Dr	Investigate a Sewer System Problem; inv sink hole by lamp leading into lake houston	\$16.00	\$46.56	\$10.93	\$0.00	\$73.49	N
	1/21/2021	2450332	8235 Lake Shore Villa Dr	Investigate Poor Water Quality of a Water System; yellow water.	\$16.00	\$76.39	\$0.65	\$0.00	\$93.04	N
	1/21/2021	2450516	7353 Fm 1960 E	Investigate Poor Water Quality of a Water System; When I arrived I was told by the manager that they had poor water quality and had low pressure tested on the side of the building walked to the meter meter had been turned off by Constrution workers	\$16.00	\$46.56	\$0.21	\$0.00	\$62.77	N
	1/21/2021	2450585	20343 Allegro Shores Ln	Replace, Adjust or Reset a Water Meter Box Lid;	\$4.00	\$11.64	\$10.05	\$0.00	\$25.69	N
	1/22/2021	2450933	7315 Fm 1960 E	No Water Call, Investigate Problem;	\$12.00	\$34.92	\$0.00	\$0.00	\$46.92	N
	1/22/2021	2451039	20323 Acapulco Cove Dr	Meet and/or Assist Consultants or Contractors at a Water System; cci needing assistance in finding lines	\$12.00	\$34.92	\$0.21	\$0.00	\$47.13	N
	1/26/2021	2452258	20206 Atascocita Lake Dr	Customer Move Out - Read Meter, Disconnect or Turn Off Service;	\$0.00	\$0.00	\$25.00	\$0.00	\$25.00	N
	1/26/2021	2452326	20206 Atascocita Lake Dr	Customer Move In - Read Meter, Reconnect or Turn On Service;	\$0.00	\$0.00	\$25.00	\$0.00	\$25.00	N
	1/22/2021	2452348	HC132 District Area	Repair, Replace or Adjust a Water Meter Box Assembly; 8330 lakeshore villa dr Replaced broken meter box	\$16.00	\$46.56	\$20.01	\$0.00	\$82.57	N
	1/22/2021	2452349	6924 Fm 1960 E	Repair, Replace or Adjust a Water Meter Box Assembly; Replaced broken meter box	\$16.00	\$46.56	\$20.01	\$0.00	\$82.57	N
	1/22/2021	2452350	6610 Fm 1960 E	Repair, Replace or Adjust a Water Meter Box Assembly; Replaced broken meter box	\$16.00	\$46.56	\$20.01	\$0.00	\$82.57	N
	1/22/2021	2452351	6700 Fm 1960 E	Repair, Replace or Adjust a Water Meter Box Assembly; Replaced broken meter box	\$16.00	\$46.56	\$20.01	\$0.00	\$82.57	N

16 Feb 2021 08:35:58AM CST

Go Green! Think before you print.

DISTRICT: HARRIS COUNTY MUD 132

INVOICE NO. 1132086 - DETAIL

Work Type / Sub Category	Date Complete	WO Number	Address	Task Details	Equipment Costs	Labor Costs	Materials/Other Service Costs	Sales Tax Total	<b>Total Costs</b>	B/C
oogor)	1/25/2021	2452772	19907 Sweetgum Forest Dr	Investigate a Water System Problem; Sink hole near manhole	\$8.00	\$25.11	\$10.93	\$0.00	\$44.04	N
	1/25/2021	2453468	20110 Atascocita Lake Dr	Flushing of a Water System; Flushed to improve water quality	\$16.00	\$50.92	\$0.21	\$0.00	\$67.13	N
	1/26/2021	2453628	19626 Pinehurst Trail Dr	Read Meter, Check For Leaks, Customer Requested; PLEASE RE READ METER AND CHECK FOR LEAKS PLEASE RUN ACCURACY TEST AND PLEASE TAG DOOR. THANK YOU,	\$8.00	\$23.28	\$0.89	\$0.00	\$32.17	N
	1/25/2021	2453702	19603 Suncove Ln	Replace, Adjust or Reset a Water Meter Box Lid; Replaced broken meter box lid	\$4.00	\$11.64	\$10.05	\$0.00	\$25.69	N
	1/26/2021	2453820	21218 Atascocita Place Dr	Reinstall Water Meter;	\$0.00	\$0.00	\$50.00	\$0.00	\$50.00	N
	1/26/2021	2455481	HC132 District Area	Meet and/or Assist Consultants or Contractors at a Water System; Meet with apartments	\$8.00	\$25.46	\$0.65	\$0.00	\$34.11	N
	1/26/2021	2455532	8010 17th Green Dr	Replace, Adjust or Reset a Water Meter Box Lid; Replaced broken meter box lid	\$4.00	\$17.46	\$11.15	\$0.00	\$32.61	N
	1/26/2021	2455534	19711 Pinehurst Trail Dr	Investigate Water System Leak; Dug around meter box found no sign of a leak, investigated further and found that a drain pipe was installed and was causing a lot of water to run down street	\$12.00	\$34.92	\$0.65	\$0.00	\$47.57	N
	1/26/2021	2455828	HC132 District Area	Meet and/or Assist Consultants or Contractors at a Water System; meet with magna flow to televise line	\$24.00	\$113.23	\$0.21	\$0.00	\$137.44	N
	1/27/2021	2456591	8514 Rebawood Dr	Investigate Water System Leak; Investigated water coming out of drain pipe made customer contact customer stated that he was draining his pool check meter box to make sure customer had no leak	\$8.00	\$23.28	\$0.65	\$0.00	\$31.93	N
	1/31/2021	2456596	20611 Tamarron Dr	Repair, Replace or Adjust a Water Meter Box Assembly; Replaced broken meter box and cleaned up around area	\$12.00	\$34.92	\$20.45	\$0.00	\$67.37	N
	1/27/2021	2456597	19507 Autumn Creek Ln	Repair, Replace or Adjust a Water Meter Box Assembly; Cut around roots replaced broken meter box cleaned around area	\$12.00	\$46.56	\$20.45	\$0.00	\$79.01	N
	1/27/2021	2456598	20226 Atascocita Lake Dr	Repair, Replace or Adjust a Water Meter Box Assembly; Cut around roots replaced broken meter box cleaned around area	\$12.00	\$34.92	\$20.45	\$0.00	\$67.37	N

16 Feb 2021 08:35:58AM CST

Go Green! Think before you print.

**DISTRICT: HARRIS COUNTY MUD 132** INVOICE NO. 1132086 - DETAIL

Work Type / Sub	Date	WO	Address	Task Details	Equipment	Labor	Materials/Other	Sales Tax	Total Costs	B/C
Category	Complete	Number			Costs	Costs	Service Costs	Total		
	1/27/2021	2456604	Dr	Replace, Adjust or Reset a Water Meter Box Lid; Reset meter box lid back on top meter box	\$4.00	\$11.64	\$0.65	\$0.00	\$16.29	N
	1/27/2021	2456605	Dr	Replace, Adjust or Reset a Water Meter Box Lid; Reset meter box lid back on top meter box	\$4.00	\$11.64	\$0.65	\$0.00	\$16.29	N
	1/27/2021	2456606		Replace, Adjust or Reset a Water Meter Box Lid; Reset meter box lid back on top meter box	\$4.00	\$11.64	\$0.65	\$0.00	\$16.29	N
	1/28/2021	2457513	20323 Allegro Shores Ln	Reinstall Water Meter;	\$0.00	\$0.00	\$50.00	\$0.00	\$50.00	N
	1/28/2021	2457515	20323 Allegro Shores Ln	Customer Move In - Read Meter, Reconnect or Turn On Service;	\$0.00	\$0.00	\$25.00	\$0.00	\$25.00	N
	1/28/2021	2457791	Area	Hang Tags in District Area (Delinquent, NSF, customer service notice, boil water notices (active & resend), VWU); hung door tags on door	\$56.00	\$174.60	\$4.81	\$0.00	\$235.41	N
	1/28/2021	2458095	20327 Allegro Shores Ln	Investigate Water System Leak; leak at meter	\$12.00	\$37.67	\$0.65	\$0.00	\$50.32	N
	1/28/2021	2458096	20523 Riverside Pines Dr	Investigate Water System Leak; leak at meter	\$4.00	\$12.56	\$0.92	\$0.00	\$17.48	N
	1/27/2021	2460981	HC132 District Area	AMR Administrative Duties;	\$0.00	\$83.94	\$0.00	\$0.00	\$83.94	N
				General Maintenance & Repairs Total	\$1,008.00	\$3,455.38	\$1,318.85	\$0.00	\$5,782.23	
Lab Fees or Laboratory Sampling										
	1/1/2021	2410178	HC132 District Area	Purchase Laboratory Services for Water System Asset;	\$0.00	\$0.00	\$346.50	\$0.00	\$346.50	N
				Lab Fees or Laboratory Sampling Total	\$0.00	\$0.00	\$346.50	\$0.00	\$346.50	
Subcontract										
Services	10/24/2020	2378029	20518 Forest Stream Dr	Purchase Subcontracted Services for Construction:	\$0.00	\$0.00	\$5,786.00	\$0.00	\$5,786.00	N
	1/8/2021	2438119		Purchase Subcontracted Services for Construction; sewer repair	\$0.00	\$0.00	\$4,371.31	\$0.00	\$4,371.31	N
				Subcontract Services Total	\$0.00	\$0.00	\$10,157.31	\$0.00	\$10,157.31	
				MW Total	\$2,412.00	\$4,913.87	\$12,254.55	\$0.00	\$19,580.42	
Maintenance, Water										
WP1	1									
Chemicals	<u> </u>									
	1/21/2021	2435337	8502 Rebawood Dr	Purchase Chemicals for Water Plant;	\$0.00	\$0.00	\$914.65	\$0.00	\$914.65	N
				Chemicals Total	\$0.00	\$0.00	\$914.65	\$0.00	\$914.65	
General Maintenance & Repairs										

16 Feb 2021 08:35:58AM CST

Go Green! Think before you print.

DISTRICT: HARRIS COUNTY MUD 132

INVOICE NO. 1132086 - DETAIL

Work Type / Sub	Date	WO	Address	Task Details	Equipment	Labor	Materials/Other	Sales Tax	Total Costs	B/C
Category	Complete	Number	8502	Cleaning at a Water Plant, clean	Costs	Costs	Service Costs	Total	\$20.42	N
	1/7/2021	2438579	Rebawood Dr	Cleaning at a Water Plant; clean cl2 room and po4 room	\$4.00	\$16.42	\$0.00	\$0.00	\$20.42	
	1/7/2021	2438581	8502 Rebawood Dr	Investigate a Problem at a Water Plant; investigate plant gate problem	\$4.00	\$16.42	\$0.21	\$0.00	\$20.63	N
	1/7/2021	2438584	8502 Rebawood Dr	Investigate a Problem at a Water Plant; jockey pump leaking	\$8.00	\$32.84	\$0.21	\$0.00	\$41.05	N
	1/7/2021	2438588	8502 Rebawood Dr	Purchase Supplies for a Water Plant; purchased supplies for plant	\$16.00	\$65.68	\$15.44	\$0.00	\$97.12	N
	1/8/2021	2439609	8502 Rebawood Dr	Investigate a Problem at a Water Plant; door hasp missing	\$48.00	\$98.52	\$0.21	\$0.00	\$146.73	N
	1/11/2021	2440914	8502 Rebawood Dr	Purchase Supplies for a Water Plant; purchase supplies	\$32.00	\$82.10	\$72.13	\$0.00	\$186.23	N
	1/14/2021	2444165	8502 Rebawood Dr	Investigate a Problem at a Water Plant; install locks	\$16.00	\$32.84	\$30.33	\$0.00	\$79.17	N
	1/15/2021	2446082	8502 Rebawood Dr	Investigate a Problem at a Water Plant; investigate low cl2	\$32.00	\$65.68	\$0.21	\$0.00	\$97.89	N
	1/16/2021	2446173	8502 Rebawood Dr	Investigate a Problem at a Water Plant; low cl2	\$32.00	\$98.52	\$0.21	\$0.00	\$130.73	N
	1/19/2021	2447641	8502 Rebawood Dr	Investigate a Problem at a Water Plant; excessive well run time	\$32.00	\$98.52	\$0.21	\$0.00	\$130.73	N
	1/20/2021	2448844	8502 Rebawood Dr	Investigate a Problem at a Water Plant; low cl2 residual	\$32.00	\$65.68	\$0.21	\$0.00	\$97.89	N
	1/26/2021	2455538	8502 Rebawood Dr	General Repairs of an Asset at a Water Plant; Tank Inspection	\$32.00	\$65.68	\$0.65	\$0.00	\$98.33	N
	1/27/2021	2456544	8502 Rebawood Dr	Cleaning at a Water Plant; miscellaneous plant cleaning	\$16.00	\$65.68	\$0.21	\$0.00	\$81.89	N
				General Maintenance & Repairs Total	\$304.00	\$804.58	\$120.22	\$0.00	\$1,228.80	
Maintenance										
	11/12/2020	2416661	8502 Rebawood Dr	Cellular Communications Monthly Service Fee; Sched#: 4676 SchedType: ELEC DateSched: 12/01/20	\$0.00	\$0.00	\$375.00	\$0.00	\$375.00	N
	1/15/2021	2444803	8502 Rebawood Dr	General Repair of a Water Plant Asset; Bleach leak on both pumps	\$64.00	\$242.92	\$8.51	\$0.00	\$315.43	N
	1/26/2021	2455949	8502 Rebawood Dr	General Repair of a Water Plant Asset; Repair leak on booster pump 4	\$110.00	\$282.33	\$3.65	\$0.00	\$395.98	N
				Maintenance Total	\$174.00	\$525.25	\$387.16	\$0.00	\$1,086.41	
Predictive Maintenance										
	1/8/2021	2432937	8502 Rebawood Dr	One Month Generator Load Test PM (Mechanical) must verify work type; Sched#: 7311 SchedType: ELEC DateSched: 01/04/21	\$64.00	\$171.17	\$0.00	\$0.00	\$235.17	N
				Predictive Maintenance Total	\$64.00	\$171.17	\$0.00	\$0.00	\$235.17	
Preventative Maintenance										
	1/4/2021	2409711	8502 Rebawood Dr	Three Month Mechanical Lubrication PM (Mechanical); Sched#: 1546 SchedType: MECH DateSched: 12/01/20	\$128.00	\$439.53	\$226.64	\$0.00	\$794.17	N

16 Feb 2021 08:35:58AM CST

Go Green! Think before you print.

DISTRICT: HARRIS COUNTY MUD 132

INVOICE NO. 1132086 - DETAIL

Work Type / Sub	Date	WO	Address	Task Details	Equipment	Labor	Materials/Other	Sales Tax	<b>Total Costs</b>	B/C
Category	Complete	Number		Preventative Maintenance Total	Costs \$128.00	Costs \$439.53	Service Costs \$226.64	Total \$0.00	\$794.17	
				Treventative maintenance rotal	Ψ120.00	ψ-100.00	Ψ220.04	ψ0.00	ψ/34.17	
Subcontract										
Services	1/15/2021	0450040	0500	Purchase Subcontracted Services	Ф0.00	<b>#0.00</b>	Ф74 <i>Е</i> 00	<b>#0.00</b>	Ф <b>7</b> 4.5.00	N.
	1/15/2021	2450840	8502 Rebawood Dr	for Water Plant; Clean up flower	\$0.00	\$0.00	\$715.00	\$0.00	\$715.00	N
			Trobawood Br	bed						
	1/25/2021	2452653	8502	Purchase Subcontracted Services	\$0.00	\$0.00	\$569.11	\$0.00	\$569.11	N
			Rebawood Dr	for Water Plant; Repair gate						
				Subcontract Services Total	\$0.00	\$0.00	\$1,284.11	\$0.00	\$1,284.11	
				WP1 Total	\$670.00	\$1,940.53	\$2,932.77	\$0.00	\$5,543.31	
WP2										
Chemicals										
	1/21/2021	2435347	19441 W Lake	Purchase Chemicals for Water	\$0.00	\$0.00	\$2,353.18	\$0.00	\$2,353.18	N
			Houston Pkwy	Plant;						
				Chemicals Total	\$0.00	\$0.00	\$2,353.18	\$0.00	\$2,353.18	
General										
Maintenance & Repairs										
Repairs	1/10/2021	2439480	19441 W Lake	Investigate a Problem at a Water	\$12.00	\$101.16	\$0.21	\$0.00	\$113.37	N
	1,10,2021	2 100 100	Houston Pkwy	Plant; freeze protection issues	Ψ12.00	ψισι.ισ	Ψ0.21	Ψ0.00	ψ110.07	.,
	1/14/2021	2444166	19441 W Lake	Investigate a Problem at a Water	\$24.00	\$65.68	\$0.21	\$0.00	\$89.89	N
			Houston Pkwy	Plant; repair and calibrate oil dripper						
	4/00/0004	0440047	19441 W Lake	Investigate a Problem at a Water	<b>#20.00</b>	ФОТ CO	ФО О4	<b>#0.00</b>	<b>#07.00</b>	N
	1/20/2021	2448847	Houston Pkwy	Plant; low cl2 residual	\$32.00	\$65.68	\$0.21	\$0.00	\$97.89	IN
	1/22/2021	2452081	19441 W Lake	Investigate a Problem at a Water	\$32.00	\$65.68	\$0.21	\$0.00	\$97.89	N
			Houston Pkwy	Plant; cl2 pump not responding to		·		·	·	
				adjustments						
	1/26/2021	2455539	19441 W Lake Houston Pkwy	General Repairs of an Asset at a Water Plant; Tank Inspection	\$24.00	\$65.68	\$0.65	\$0.00	\$90.33	N
	1/28/2021	2457987	19441 W Lake	Cleaning at a Water Plant; plant	\$16.00	\$65.68	\$0.65	\$0.00	\$82.33	N
	1/20/2021	2407507	Houston Pkwy	cleaning	Ψ10.00	ψ00.00	ψ0.00	ψ0.00	ψ02.00	
				General Maintenance & Repairs	\$140.00	\$429.56	\$2.15	\$0.00	\$571.71	
				Total						
Maintenance										
	1/22/2021	2450995	19441 W Lake	General Repair of a Water Plant	\$48.00	\$145.75	\$8.51	\$0.00	\$202.26	N
			Houston Pkwy	Asset; Replace tube  Maintenance Total	\$48.00	\$145.75	\$8.51	\$0.00	\$202.26	
Drodietice				ivianiteriance rotal	<b>⊅</b> 40.00	φ140.70	φο. <b>3</b> Ι	φυ. <b>0</b> 0	<b>⊅∠∪∠.∠0</b>	
Predictive Maintenance										
a itoriarioo	1/26/2021	2432938	19441 W Lake	One Month Generator Load Test	\$48.00	\$193.85	\$0.00	\$0.00	\$241.85	N
			Houston Pkwy	PM (Mechanical) must verify work	,	,	,	, , , ,		
				type; Sched#: 7312 SchedType:						
				ELEC DateSched: 01/04/21	A40.00	#400 C=	***	***	6044.6=	
				Predictive Maintenance Total	\$48.00		\$0.00		\$241.85	
				WP2 Total	\$236.00	\$769.16	\$2,363.83		\$3,368.99	
				WP Total	\$906.00	\$2,709.69	\$5,296.60	\$0.00	\$8,912.30	
				Invoice Total	\$7,068.50	\$14,886.77	\$34,064.15	\$0.00	\$56,019.42	

#### HC 132 Pymts for 1/1/20 - 1/31/20

				Н	IC 132 Pymts fo	r 1/1/20 - 1/31/20				
Web - CC		CC Instapay	IVR - CC		Instapay - Eck	Bank ACH	IVR - Eck	Uscan	Ireceivable	Walk in
228	119	20	58	97	6	387	57	456	409	7
				н	C 132 Pymts fo	2/1/20 - 2/28/20	Total Pa	yments	1844	
Web - CC		CC Instapay	IVR - CC 46	Web - Eck	Instapay - Eck	Bank ACH 398	IVR - Eck		Jreceivable 365	Walk in
185	131	17	46		2	398 r 3/1/20 - 3/31/20	57 Total Pa	470 yments	365 1768	8
Web - CC	128	CC Instapay	IVR - CC	Web - Eck	Instapay - Eck	Bank ACH	IVR - Eck	Uscan 441	Jreceivable 384	Walk in
-3-					IC 132 Pymts fo	74/1/20 - 4/30/20	Total Pa		1791	
Web - CC		CC Instapay	IVR - CC		Instapay - Eck	Bank ACH	IVR - Eck	Uscan	Ireceivable	Walk in
194	126	18	44	92 H	IC 132 Pymts fo	405 r 5/1/20 - 5/31/20	Total Pa	434 yments	401 1759	3
Web - CC	CC ACH	CC Instapay	IVR - CC	Web - Eck	Instapay - Eck	Bank ACH	IVR - Eck	Uscan	Ireceivable	Walk in
201	127	13	35	89	2	409	50	414	410	13
				н	IC 132 Pymts fo	6/1/20 - 6/30/20	Total Pa	yments	1763	
Web - CC		CC Instapay	IVR - CC	Web - Eck	Instapay - Eck 6	Bank ACH	IVR - Eck	Uscan	Jreceivable	Walk in
191	130	16	44			417 r 7/1/20 - 7/31/20	42 Total Pa	447 yments	416 1805	7
Web - CC	CC ACH	CC Instapay	IVR - CC	Web - Eck	Instapay - Eck	Bank ACH	IVR - Eck 48	Uscan 424	Ireceivable 423	Walk in
						r 8/1/20 - 8/31/20	Total Pa		1773	
Web - CC	CC ACH	CC Instapay	IVR - CC	Web - Eck	Instapay - Eck	Bank ACH	IVR - Eck	Uscan	Ireceivable	Walk in
			11	н	IC 132 Pymts fo	9/1/20 - 9/30/20	Total Pa	yments	1816	
Web - CC		.C Instapay	IVR - CC		Instapay - Eck	Bank ACH	IVR - Eck		Ireceivable	Walk in
215	133	26	50	93	3	437	58	413	404	4
						10/1/20 - 10/31/20			1836	
Web - CC 196	233	CC Instapay	IVR - CC 49	Web - Eck	Instapay - Eck	Bank ACH	IVR - Eck 59	Uscan 410	Treceivable 383	Walk ii
_					132 Pymts for	11/1/20 - 11/30/20	Total Pa	yments	1794	
Web - CC	CC ACH 128	CC Instapay	IVR - CC		Instapay - Eck	Bank ACH	IVR - Eck		Ireceivable	Walk in
197	128	30	52	93 HC		445 12/1/20 - 12/31/20	59 Total Pa	381 yments	383 1782	8
Web - CC	CC ACH	CC Instapay	IVR - CC	Web - Frk	Instapay - Eck	Bank ACH	IVR - Eck	Uscan	Ireceivable	Walk in
227	130	24	52	94	4	441	55	421	389	9
				Н	IC 132 Pymts fo	r 1/1/21 - 1/31/21	Total Pa	yments	1846	
Web - CC	CC ACH	CC Instapay	IVR - CC	Web - Eck	Instapay - Eck	Bank ACH	IVR - Eck	Uscan 388	Jreceivable 288	Walk in
IVR - CC = Web - Eck = Instapay Eck	Customers Customer Customer Customer Customer	set up for re used the sca made a cred made a pay used the sca set up for re	it card paym ment by che in code on bi ecurring draf	nent online ft with their Il to make a nent by phoi ck online Il to make a ft with their	payment with ne payment with bank account		Total Pa		1800	3
IVR - Eck =	Customers	set up for re	ecurring draf	t with their	nauk acconnt					

16 Feb 2021 08:17:58AM CST

Sched#	District	Asset ID	Asset Description	Asset Address	<b>Activity Code</b>		Interval	<b>Last Comp</b>	Next Sched
2440	HC132	HC132-LS1	Harris County MUD # 132 - Lift Station # 1	Rd E		Six Month Mechanical Lubrication PM (Mechanical)	6-M	4/6/2020	3/1/2021
	HC132	HC132-LS1	Harris County MUD # 132 - Lift Station # 1	Rd E	PM12MSUBP M	Annual Submersible Pump PM (Mechanical) must verify work type	12-M	3/20/2020	3/1/2021
	HC132	HC132-LS1	Harris County MUD # 132 - Lift Station # 1	Rd E		Annual Mechanical Lubrication PM (Mechanical)	12-M	4/13/2020	3/1/2021
	HC132	HC132-LS1	Harris County MUD # 132 - Lift Station # 1	Rd E	DEL	Annual Generator Electrical Load Test for a	12-M	3/25/2020	3/1/2021
4673	HC132	HC132-LS1	Harris County MUD # 132 - Lift Station # 1	Rd E	MTXCCCOM	Cellular Communications Monthly Service Fee	1-M	11/18/2020	3/1/2021
7057	HC132	HC132-LS1	Harris County MUD # 132 - Lift Station # 1	Rd E	PMLSCLEAN	Lift Station Cleanup	1-M	11/17/2020	3/1/2021
	HC132	HC132-LS1	Harris County MUD # 132 - Lift Station # 1	Rd E		One Month Generator Load Test PM (Mechanical) must verify	1-M	2/9/2021	3/1/2021
	HC132	HC132-LS2	Harris County MUD # 132 - Lift Station # 2	Pt	PM12MSUBP M	Annual Submersible Pump PM (Mechanical) must verify work type	12-M	3/3/2020	3/1/2021
	HC132	HC132-LS2	Harris County MUD # 132 - Lift Station # 2	Pt	DEL	Annual Generator Electrical Load Test for a	12-M	3/26/2020	3/1/2021
	HC132	HC132-LS2	Harris County MUD # 132 - Lift Station # 2	7603 Kings River Pt	PM12MMCHL	Annual Mechanical Lubrication PM (Mechanical)	12-M	3/25/2020	3/1/2021
<u>5353</u>	HC132	HC132-LS2	Harris County MUD # 132 - Lift Station # 2	7603 Kings River Pt	PM6MMECHL	Six Month Mechanical Lubrication PM (Mechanical)	6-M	9/17/2020	3/1/2021
7309	HC132	HC132-LS2	Harris County MUD # 132 - Lift Station # 2	7603 Kings River Pt	PM1MGENLD	One Month Generator Load Test PM (Mechanical) must verify	1-M	2/9/2021	3/1/2021
	HC132	HC132-LS3	Harris County MUD # 132 - Lift Station # 3	Point Dr		Six Month Mechanical Lubrication PM (Mechanical)	6-M	9/17/2020	3/1/2021
	HC132	HC132-LS3	Harris County MUD # 132 - Lift Station # 3	Point Dr	PM12MSUBP M	Annual Submersible Pump PM (Mechanical) must verify work type	12-M	3/2/2020	3/1/2021
	HC132	HC132-LS3	Harris County MUD # 132 - Lift Station # 3	21310 Atascocita Point Dr	DEL	Annual Generator Electrical Load Test for a Generator	12-M	3/25/2020	3/1/2021
3637	HC132	HC132-LS3	Harris County MUD # 132 - Lift Station # 3	21310 Atascocita Point Dr	PM12MMCHL	Annual Mechanical Lubrication PM (Mechanical)	12-M	3/26/2020	3/1/2021

16 Feb 2021 08:17:58AM CST

Sched#	District	Asset ID	Asset Description	Asset Address	<b>Activity Code</b>	Activity Description	Interval	<b>Last Comp</b>	<b>Next Sched</b>
	HC132	HC132-LS3	Harris County MUD # 132 - Lift Station # 3	21310 Atascocita Point Dr	PM1MGENLD	Load Test PM (Mechanical) must verify work type	1-M	2/9/2021	3/1/2021
	HC132	HC132-WP1	Harris County MUD # 132 - Water Plant # 1	8502 Rebawood Dr	PM12MMCHL	Annual Mechanical Lubrication PM (Mechanical)	12-M	4/6/2020	3/1/2021
<u>3649</u>	HC132	HC132-WP1	Harris County MUD # 132 - Water Plant # 1	8502 Rebawood Dr	PM12MGENL DEL	Annual Generator Electrical Load Test for a Generator	12-M	3/24/2020	3/1/2021
<u>4676</u>	HC132	HC132-WP1	Harris County MUD # 132 - Water Plant # 1	8502 Rebawood Dr	MTXCCCOM	Cellular Communications Monthly Service Fee	1-M	11/18/2020	3/1/2021
4938	HC132	HC132-WP1	Harris County MUD # 132 - Water Plant # 1	8502 Rebawood Dr	PM6MMECHL	Six Month Mechanical Lubrication PM (Mechanical)	6-M	9/14/2020	3/1/2021
	HC132	HC132-WP1	Harris County MUD # 132 - Water Plant # 1	8502 Rebawood Dr		Load Test PM (Mechanical) must verify work type	1-M	2/9/2021	3/1/2021
	HC132	HC132-WP2	Harris County MUD # 132 - Water Plant # 2	19441 W Lake Houston Pkwy		Annual Mechanical Lubrication PM (Mechanical)	12-M	3/25/2020	3/1/2021
<u>3651</u>	HC132	HC132-WP2	Harris County MUD # 132 - Water Plant # 2	19441 W Lake Houston Pkwy	PM12MGENL DEL	Annual Generator Electrical Load Test for a Generator	12-M	3/27/2020	3/1/2021
4939	HC132	HC132-WP2	Harris County MUD # 132 - Water Plant # 2	19441 W Lake Houston Pkwy	PM6MMECHL	Six Month Mechanical Lubrication PM (Mechanical)	6-M	9/15/2020	3/1/2021
7312	HC132	HC132-WP2	Harris County MUD # 132 - Water Plant # 2	19441 W Lake Houston Pkwy	PM1MGENLD	One Month Generator Load Test PM (Mechanical) must verify work type	1-M	2/9/2021	3/1/2021
<u>1546</u>	HC132	HC132-WP1	Harris County MUD # 132 - Water Plant # 1	8502 Rebawood Dr	PM3MMCHL	Three Month Mechanical Lubrication PM (Mechanical)	3-M	1/4/2021	3/3/2021
<u>1547</u>	HC132	HC132-WP2	Harris County MUD # 132 - Water Plant # 2	19441 W Lake Houston Pkwy	PM3MMCHL	Three Month Mechanical Lubrication PM (Mechanical)	3-M	12/31/2020	3/3/2021
<u>3101</u>	HC132	HC132-LS1	Station # 1	8411 Fm 1960 Rd E	PM12MESCN	Annual Electrical System & MCC PM (Electrical)	12-M	4/16/2020	4/1/2021
	HC132	HC132-LS2	Station # 2	7603 Kings River Pt		Annual Electrical System & MCC PM (Electrical)	12-M	4/23/2020	4/1/2021
7058	HC132	HC132-LS2	Harris County MUD # 132 - Lift Station # 2	Pt		Lift Station Cleanup	6-M	10/14/2020	4/1/2021
3103	HC132	HC132-LS3	Harris County MUD # 132 - Lift Station # 3	21310 Atascocita Point Dr	PM12MESCN	Annual Electrical System & MCC PM (Electrical)	12-M	4/22/2020	4/1/2021

16 Feb 2021 08:17:58AM CST

Sched#	District	Asset ID	Asset Description	Asset Address	<b>Activity Code</b>	Activity Description	Interval	<b>Last Comp</b>	<b>Next Sched</b>
	HC132	HC132-LS3	Harris County MUD # 132 - Lift Station # 3	21310 Atascocita Point Dr		Lift Station Cleanup	6-M	10/14/2020	4/1/2021
	HC132	HC132-WP1	Harris County MUD # 132 - Water Plant # 1	8502 Rebawood Dr		& MCC PM (Electrical)	12-M	4/20/2020	4/1/2021
	HC132	HC132-WP1	Harris County MUD # 132 - Water Plant # 1	8502 Rebawood Dr	D	System PM (Chlorination) must verify	12-M	4/14/2020	4/1/2021
	HC132	HC132-WP2	Harris County MUD # 132 - Water Plant # 2	19441 W Lake Houston Pkwy		Annual Electrical System & MCC PM (Electrical)		4/22/2020	4/1/2021
	HC132	HC132-WP2		19441 W Lake Houston Pkwy	D	Annual Chemical Feed System PM (Chlorination) must verify	12-M	4/14/2020	4/1/2021
	HC132	HC132-LS1		Rd E	PM3MADLR	Three Month Communication & Alarm System PM (Electrical)	3-M	11/9/2020	
	HC132	HC132-LS2	Harris County MUD # 132 - Lift Station # 2	Pt	PM3MADLR	Three Month Communication & Alarm System PM (Electrical)	3-M	11/9/2020	5/1/2021
	HC132	HC132-LS3	Harris County MUD # 132 - Lift Station # 3	Point Dr	PM3MADLR	Three Month Communication & Alarm System PM (Electrical)	3-M	11/9/2020	5/1/2021
	HC132	HC132-WP1	Harris County MUD # 132 - Water Plant # 1	8502 Rebawood Dr	PM3MADLR	Three Month Communication & Alarm System PM (Electrical)	3-M	11/11/2020	5/1/2021
	HC132	HC132-WP2		19441 W Lake Houston Pkwy	PM3MADLR	Three Month Communication & Alarm System PM (Electrical)	3-M	11/9/2020	5/1/2021
<u>6285</u>	HC132	HC132-LS1	Harris County MUD # 132 - Lift Station # 1	8411 Fm 1960 Rd E	PM6MMCKLV	Six Month Check Valve PM (Mechanical) must verify work type	6-M	2/1/2021	8/1/2021
	HC132	HC132-LS1	Harris County MUD # 132 - Lift Station # 1	Rd E		Lift Station Cleanup	6-M	1/21/2021	8/1/2021
	HC132	HC132-LS2	Harris County MUD # 132 - Lift Station # 2	Pt		Six Month Check Valve PM (Mechanical) must verify work type	6-M	2/1/2021	8/1/2021
	HC132	HC132-LS1	Harris County MUD # 132 - Lift Station # 1	Rd E	Υ	Annual Infrared Survey PM (Electrical) must verify work type	12-M	11/16/2020	
	HC132	HC132-LS2	Harris County MUD # 132 - Lift Station # 2	Pt	Υ	Annual Infrared Survey PM (Electrical) must verify work type	12-M	11/16/2020	
3153	HC132	HC132-LS3	Harris County MUD # 132 - Lift Station # 3	21310 Atascocita Point Dr	PM12MIFRSR Y	Annual Infrared Survey PM (Electrical) must verify work type	12-M	11/16/2020	11/1/2021

## HC132 - InfraSMART (Scheduled Maintenance Asset Reliability Tracker)

16 Feb 2021 08:17:58AM CST

Sched#	District	Asset ID	Asset Description	Asset Address	<b>Activity Code</b>	Activity Description	Interval	<b>Last Comp</b>	<b>Next Sched</b>
<u>3154</u>	HC132	HC132-WP1	Harris County MUD # 132 -	8502 Rebawood	PM12MIFRSR	Annual Infrared Survey	12-M	11/24/2020	11/1/2021
			Water Plant # 1	Dr	Υ	PM (Electrical) must			
						verify work type			
<u>3155</u>	HC132	HC132-WP2	Harris County MUD # 132 -	19441 W Lake	PM12MIFRSR	Annual Infrared Survey	12-M	11/12/2020	11/1/2021
			Water Plant # 2	Houston Pkwy	Υ	PM (Electrical) must			
						verify work type			

Harris County Municip	al Utility Dist	rict No. 1	32
DISPOSITION	First Call Resolution	Number of Calls	Percentage
NA	2	31	6.45
Billing Inquiries	9	27	33.33
General Account Inquires	7	16	43.75
MVI	3	14	21.43
Outbound Call to Area Manager/Other Dept	4	8	50.00
Service Outages/Leaks	2	5	40.00
MVI/MVO	2	4	50.00
Adjustment Requests	0	3	0.00
Escalation	1	2	50.00
High Consumption	0	2	0.00
мvо	0	2	0.00
Reread	0	2	0.00
Delinquency	1	1	100.00
IVR/AVR Payment Inquiries	1	1	100.00
Miscellaneous	0	1	0.00
No Water	0	1	0.00
COVID19			
Current Resident/Pulled Meter			
Misapplied Payment			
Password Reset			
Payment Plan			
Sewage Issue			
Smart Meter Inquiries			
Trash Inquiry			
Water Quality Concern	0	1	0
TOTAL	32	121	3.78125

Sample	PWSID	PWS Name	Sample Site	County	Collection	Collection	Collector	Analysis	System	Sample	Source	Chlorine	Total	E. coli
ID	PWSID	PWS Name	Sample Site	County	Date	Time	Collector	Time	Туре	Туре	Source	mg/L	Coliform	L. COII
1210499	1010616	HC MUD 132	7722 Twelth Fairway	Harris	01/06/21	12:13	RD	18:00	Public	Distribution	Well	1.72	not found	not found
1210500	1010616	HC MUD 132	20327 Sunny Shore	Harris	01/06/21	12:20	RD	18:00	Public	Distribution	Well	1.34	not found	not found
1210501	1010616	HC MUD 132	20335 Atascocita Shores	Harris	01/06/21	12:27	RD	18:00	Public	Distribution	Well	1.56	not found	not found
1210502	1010616	HC MUD 132	8338 Bunker Bend	Harris	01/06/21	12:34	RD	18:00	Public	Distribution	Well	1.25	not found	not found
1210503	1010616	HC MUD 132	8702 Summit Pines	Harris	01/06/21	12:41	RD	18:00	Public	Distribution	Well	1.69	not found	not found
1212244	1010616	HC MUD 132	7722 Twelfth Fairway	Harris	01/19/21	11:29	RD	17:25	Public	Distribution	Well	1.72	not found	not found
1212245	1010616	HC MUD 132	Woods on Fairway 16	Harris	01/19/21	11:36	RD	17:25	Public	Distribution	Well	1.79	not found	not found
1212246	1010616	HC MUD 132	8602 Pine Shores	Harris	01/19/21	11:43	RD	17:25	Public	Distribution	Well	1.49	not found	not found
1212247	1010616	HC MUD 132	8702 Summit Pines	Harris	01/19/21	11:51	RD	17:25	Public	Distribution	Well	1.53	not found	not found
1212256	1010616	HC MUD 132	7068 FM 1960 24 Fitness	Harris	01/19/21	12:59	RD	17:25	Public	Distribution	Well	1.85	not found	not found



## **ENGINEER'S REPORT**

**Date:** February 18, 2021

**To:** Harris County MUD No. 132 Board of Directors

From: Nicholas N. Bailey, P.E.

BGE, Inc.

## 7. Approve Engineer's Report:

a. Annual Tank Evaluations: Update

Tank	Next	Age/Last	Comments
	Evaluation	Recoat	
WP2 welded GST	Mar-21	2011/2012	2020: Interior and exterior inspected. Consider full rehab in winter 2021-2022.
WP1 HPT1	Aug-21	1997/2018	2020: Exterior and interior. Good overall
			condition.
WP1 HPT3	Aug-21	2010/2018	2020: Exterior and interior. Good overall
			condition.
WP1 bolted GST	Aug-21	1996/2018	2020: Exterior and interior. Fair overall condition.
WP2 HPT1	Oct-21	2014/2014	2020: Exterior and interior. Fair overall condition.
			No corrective action recommended at this time.
WP1 HPT2	Oct-21	1998/2010	2020: Exterior and interior. Fair overall condition.
			Consider full rehab within next three years.
WP2 bolted GST	Sep-21	1994/Unknown	2020: Overall fair exterior condition with mild
			corrosion present. Exterior inspection only.
WP1 welded GST Sep-21 2010/		2010/2010	2020: Exterior only. Fair overall condition.
WP2 HPT2	TBD	2019	Installed in October 2019

We will begin performing the annual tank inspections in March. We will plan on rehabbing the WP2 welded GST and WP1 HPT2 next winter.

## b. Capital Improvement Projects:

A schedule for the current projects is attached.

Engineer's Report Harris County MUD No. 132 February 18, 2021 Page 2 of 4

## i. Waterline Replacement, Phase 2: ACTION ITEM

We opened bids for this project on Wednesday, January 27, and nine bids were received. The lowest bid was submitted by Android Construction Services, LLC in the amount of \$1,875,397.00. Attached is the bid tab with Recommendation of Award letter. We recommend that the construction contract be awarded to Android Construction Services, LLC for the proposed amount. The scope of Phase II includes replacement of the waterlines in the Pinehurst of Atascocita Sect 2, Atascocita Villas Sect 1, Club Point at Pinehurst of Atascocita Sect 3, and Atascocita Shores Section 2 platted subdivision sections.

## ii. Waterline Replacement, Phase 3: Update

We have started the topo survey and preliminary design work for the Phase 3 waterline replacement project, for the Option B area as approved last month. Option B includes Pinehurst of Atascocita Section 1, Pinehurst of Atascocita Section 9, and Golf Villas of Atascocita (Pinehurst of Atascocita Section 3, Reserve A).

## iii. Rehabilitation of Lift Station Nos. 2 and 3: Update

The contractor (T. Gray Utility & Rehab) continues to work on project submittals, and the Notice to Proceed was issued on December 1<sup>st</sup>. The project includes a new electrical control panel and wet well equipment at Lift Station No. 3, per request of the Operator.

## iv. Wooden Bridge, Bulkhead and Downstream Drainage: Update

We are working to set up another site meeting with WadeCon, LLC regarding the timber weir / bulkhead replacement and the downstream ditch drainage repairs. Last week, they indicated that they wanted to start work late this week, but with the weather problems, this schedule will likely be pushed. They have executed a "short form" contract for the work, and we will coordinate their mobilization schedule with the golf course.

## c. Additional Drainage Areas: Update

Below is our list of areas of potential drainage improvements:

Engineer's Report Harris County MUD No. 132 February 18, 2021 Page 3 of 4

- 1. Pinehurst of Atascocita Sect 1 Drainage Improvements We have been evaluating the topographic survey data picked up by our survey crew for the areas around Point Holes 8 and 9. We will prepare some recommended options for reducing the golf course drainage into the Sunny Shores drainage system, which we will present to the MUD board and the golf course representatives.
- 2. Storm Sewer on Kings River Point We continue to have discussions with the residents on Kings River Point adjacent to the side lot storm sewer that was rehabilitated in 2018. We have evaluated the recent televising of the line, which shows a significant sag but no breaks in the storm sewer segment between the two manholes. There does appear to be a break in the connection between the final manhole and the storm sewer segment that outfalls to the lake.
- 3. Golf Course at Spoonwood Drive and Atascocita Shore Consider possibility of providing berm along golf course area on west side of Spoonwood to help prevent overflow into houses to the north. I'll discuss with the golf course personnel regarding their ability to assist with some of these dirt work items.
- 4. Shore Hole Nos. 4 and 5 Drainage behind homes on Kings Crown Ct.

## d. AWIA 2018 Requirements: Update

As discussed and approved last month, we are moving forward with the risk and resilience assessment (RRA) as part of the AWIA 2018 requirements. We expect to have a draft ready for board review in a couple of months.

## e. Atascocita Joint Operations Board: Update

The board met on Tuesday. Design on rehabilitation work on the WWTP continues.

## f. Development Plan Reviews: Update

We have provided an approval letter for a gym addition at Oak Forest Elementary which included a private fire hydrant and water line extension off of HCMUD132's existing 16" water line on FM1960.

We have received plans for review for a proposed Raising Cane's restaurant to be located at the former Taco Cabana site on FM1960. We have requested more information regarding proposed water and sanitary sewer capacity.

We also have received plans for a proposed buildout for a Kajun King Kitchen Louisiana Style restaurant in the retail center at the NE corner of FM1960 and Pinehurst Trail.

Engineer's Report Harris County MUD No. 132 February 18, 2021 Page 4 of 4

g. Review and Authorize Capacity Commitments: No Updates

## **ACTION ITEMS:**

1. Approve bid results and award contract for Waterline Replacement, Phase 2.



January 27, 2021

Harris County Municipal Utility District No. 132 c/o Norton Rose Fulbright US L.L.P. 1301 McKinney, Suite 5100 Houston, Texas 77010-3095

ATTN: Ms. Kathleen Ellison

Re: Recommendation of Award

Water Line Replacement Phase 2

**BGE Job No. 7587-00** 

Dear Ms. Ellison:

On Wednesday, January 27, 2021, nine bid proposals were received for the referenced project. Android Construction Services, LLC submitted the lowest total bid in the amount of \$1,875,397.00.

The contractor has successfully completed numerous similar projects for developments in Houston and the surrounding areas. Based on the bid submitted, it is recommended that Android Construction Services, LLC be authorized to perform this work for the proposed amount of \$1,875,397.00, contingent upon approved construction plans and verification of their bonds and insurance coverage.

Upon your approval, we will begin immediately to prepare and circulate the appropriate contract documents for execution. Should you have any questions or require any additional information, please call me at 281-558-8700. Please find attached a copy of the bid tabulation.

Sincerely,

Nicholas N. Bailey, PE Senior Project Manager

cc: Ms. Jane Maher – Norton Rose Fulbright US LLP

Mr. Kyle Adams – BGE, Inc.

BGE CM – Houston TCEQ – Houston

Waterline Replacement - Phase 2

**Bid Tabulation** 

Bid Date: Wednesday, January 27, 2021

BGE Job No. 8455-00

	Unit A: Base	Unit B: Supplemental	
BIDDERS	Bid Items	Bid Items	TOTAL BID
Android Construciton	\$1,848,597.00	\$26,800.00	\$1,875,397.00
Statewide Servicves	\$1,842,391.00	\$40,600.00	\$1,882,991.00
D. L. Elliott Enterprises	\$2,105,634.00	\$35,800.00	\$2,141,434.00
Complete Concrete	\$2,199,685.00	\$36,300.00	\$2,235,985.00
Scohil Construction Services	\$2,249,301.00	\$38,800.00	\$2,288,101.00
Resicom	\$2,308,949.00	\$38,200.00	\$2,347,149.00
DL Glover	\$2,507,276.00	\$56,750.00	\$2,564,026.00
Preferred Industrial Contractors	\$2,604,207.42	\$48,800.00	\$2,653,007.42
Eastex Utility Construction	\$3,024,524.84	\$117,373.00	\$3,141,897.84

## Waterline Replacement - Phase 2

**Bid Tabulation** 

Bid Date: Wednesday, January 27, 2021

**BGE Job No. 8455-00** 

Denotes Mathematical Errors		Android (	Constr	ruciton	Statewic	le Ser	/icves	D. L. Ellio	tt Ente	rprises
	QUANTITY	UNIT		ITEM	UNIT		ITEM	UNIT		ITEM
ITEM	& UNIT	COST		TOTAL	COST		TOTAL	COST		TOTAL
UNIT A: BASE BID ITEMS										
1. Mobilization; Demobilization; Bonds; Insurance	1 LS	\$ 52,000.00	\$	52,000.00	\$ 36,000.00	\$	36,000.00	\$ 40,000.00	\$	40,000.00
Furnish, Install and Maintain Traffic Control Devices and appurtenances, in accordance with the Texas Manual on Uniform Traffic Control Devices (Latest Edition)										
	1 LS	\$ 4,000.00	\$	4,000.00	\$ 33,000.00	\$	33,000.00	\$ 8,000.00	\$	8,000.00
Site Restoration Including Replacement of Traffic Signs, Irrigation Systems, Remove and Replace Fence, etc.										
	1 LS	\$ 12,000.00	\$	12,000.00	\$ 56,000.00	\$	56,000.00	\$ 50,000.00	\$	50,000.00
4. C900-DR18 (class 235) P.V.C. Water Line (all depths), Trenchless Installation, (including bends, wyes, crosses, plugs and clamps, reducers and tees):										
a. 4" Pipe - Restrained Joint	1,071 LF	\$ 26.00	\$	27,846.00	\$ 23.00	\$	24,633.00	\$ 30.00	\$	32,130.00
b. 6" Pipe - Restrained Joint	2,801 LF	\$ 31.00	\$	86,831.00	\$ 27.00	\$	75,627.00	\$ 43.00	\$	120,443.00
c. 6" Pipe - Restrained Joint with Steel Casing	212 LF	\$ 125.00	\$	26,500.00	\$ 96.00	\$	20,352.00	\$ 120.00	\$	25,440.00
d. 8" Pipe - Restrained Joint	5,962 LF	\$ 46.00	\$	274,252.00	\$ 39.00	\$	232,518.00	\$ 57.00	\$	339,834.00
e. 8" Pipe - Restrained Joint with Steel Casing	1,467 LF	\$ 155.00	\$	227,385.00	\$ 110.00	\$	161,370.00	\$ 165.00	\$	242,055.00
f. 12" Pipe - Restrained Joint	9,279 LF	\$ 57.00	\$	528,903.00	\$ 65.00	\$	603,135.00	\$ 83.00	\$	770,157.00
g. 12" Pipe - Restrained Joint with Steel Casing	463 LF	\$ 220.00	\$	101,860.00	\$ 182.00	\$	84,266.00	\$ 200.00	\$	92,600.00

## Waterline Replacement - Phase 2

**Bid Tabulation** 

Bid Date: Wednesday, January 27, 2021

**BGE Job No. 8455-00** 

Denotes Mathematical Errors		Android (		Ĭ	Statewic	de Ser	vicves	D. L. Ellio	tt Ente	rprises
	QUANTITY	UNIT	ITEM	ľ	UNIT		ITEM	UNIT		ITEM
ITEM	& UNIT	COST	TOTAL		COST		TOTAL	COST		TOTAL
5. Gate Valve and Box: a. 6" Pipe	36 EA	\$ 1,200.00	\$ 43,200.00		\$ 1,250.00	\$	45,000.00	\$ 750.00	\$	27,000.00
b. 8" Pipe	28 EA	\$ 1,600.00	\$ 44,800.00		\$ 1,650.00	\$	46,200.00	\$ 1,100.00	\$	30,800.00
c. 12" Pipe	21 EA	\$ 2,400.00	\$ 50,400.00		\$ 2,850.00	\$	59,850.00	\$ 2,500.00	\$	52,500.00
6. Fire Hydrant (including cut-open leads; all depths):	31 EA	\$ 5,500.00	\$ 170,500.00		\$ 4,000.00	\$	124,000.00	\$ 3,000.00	\$	93,000.00
7. C900-DR18 (class 235) P.V.C. 6" Water Line with Steel Casing (all depths) for F.H. Leads, Trenchless Construction, Complete-in-Place, In Accordance with the Plans and Specifications	96 LF	\$ 95.00	\$ 9,120.00		\$ 115.00	\$	11,040.00	\$ 100.00	\$	9,600.00
8. 12" x 12" TS&V	1 EA	\$ 3,500.00	\$ 3,500.00		\$ 8,500.00	\$	8,500.00	\$ 8,000.00	\$	8,000.00
9. Cut, Plug and Abandon Existing 6" Waterline, Complete-ir Place, In Accordance with the Plans and Specifications	1- 3 EA	\$ 500.00	\$ 1,500.00		\$ 500.00	\$	1,500.00	\$ 900.00	\$	2,700.00
10. Cut, Plug and Abandon Existing 8" Waterline, Complete-ir Place, In Accordance with the Plans and Specifications	1- 5 EA	\$ 700.00	\$ 3,500.00		\$ 500.00	\$	2,500.00	\$ 950.00	\$	4,750.00
11. Cut, Plug and Abandon Existing 12" Waterline, Complete- in-Place, In Accordance with the Plans and Specifications		\$ 1,100.00	\$ 5,500.00		\$ 675.00	\$	3,375.00	\$ 1,200.00	\$	6,000.00
12. 6" Wet Connection, Complete-in-Place, In Accordance with the Plans and Specifications	3 EA	\$ 750.00	\$ 2,250.00		\$ 550.00	\$	1,650.00	\$ 1,100.00	\$	3,300.00
13. 8" Wet Connection, Complete-in-Place, In Accordance with the Plans and Specifications	5 EA	\$ 950.00	\$ 4,750.00		\$ 550.00	\$	2,750.00	\$ 1,300.00	\$	6,500.00

## Waterline Replacement - Phase 2

Bid Tabulation Bid Date: Wednesday, January 27, 2021 BGE Job No. 8455-00

Denotes Mathematical Errors		Android (	Const	ruciton			Statewid	e Ser	vicves	D. L. Ellio	tt Ente	erprises
	QUANTITY	UNIT		ITEM		Ĺ	JNIT		ITEM	UNIT		ITEM
ITEM	& UNIT	COST		TOTAL		С	OST		TOTAL	COST		TOTAL
14. 12" Wet Connection, Complete-in-Place, In Accordance with the Plans and Specifications	5 EA	\$ 1,150.00	\$	5,750.00		\$	800.00	\$	4,000.00	\$ 1,500.00	\$	7,500.00
15. Remove and Salvage Existing Fire Hydrant, Complete-in- Place, In Accordance with the Plans and Specifications	29 EA	\$ 100.00	\$	2,900.00	_	\$	600.00	\$	17,400.00	\$ 100.00	\$	2,900.00
16. Cut Ex. Valve Risers to be Abandoned Below Grade and Bury	70 EA	\$ 50.00	\$	3,500.00	_	\$	225.00	\$	15,750.00	\$ 30.00	\$	2,100.00
17. 2-inch Blow-Off Valve with Box, Complete-in-Place, In Accordance with the Plans and Specifications	7 EA	\$ 250.00	\$	1,750.00		\$	990.00	\$	6,930.00	\$ 1,000.00	\$	7,000.00
18. Plug and Clamp Proposed 4" Waterline, Complete-in- Place, In Accordance with the Plans and Specifications	5 EA	\$ 200.00	\$	1,000.00	-	\$	440.00	\$	2,200.00	\$ 100.00	\$	500.00
19. Plug and Clamp Proposed 6" Waterline, Complete-in- Place, In Accordance with the Plans and Specifications	1 EA	\$ 300.00	\$	300.00		\$	465.00	\$	465.00	\$ 125.00	\$	125.00
20. Plug and Clamp Proposed 8" Waterline, Complete-in- Place, In Accordance with the Plans and Specifications	2 EA	\$ 400.00	\$	800.00	-	\$	500.00	\$	1,000.00	\$ 150.00	\$	300.00
21. Single Short Service Replacement Incl. Reconnect To Meter, Complete-in-Place, In Accordance with the Plans and Specifications	128 EA	\$ 600.00	\$	76,800.00		\$	475.00	\$	60,800.00	\$ 500.00	\$	64,000.00
22. Long Service Replacement Incl. Reconnect To Meter, Complete-in-Place, In Accordance with the Plans and Specifications	94 EA	\$ 800.00	\$	75,200.00		\$	1,070.00	\$	100,580.00	\$ 600.00	\$	56,400.00
TOTAL, UNIT A			\$	1,848,597.00				\$	1,842,391.00		\$	2,105,634.00

## Waterline Replacement - Phase 2

**Bid Tabulation** 

Bid Date: Wednesday, January 27, 2021

**BGE Job No. 8455-00** 

Denotes Mathematical Errors		Android	Construciton		S	tatewide	Servic	ves	D. L. Ellic	tt Ente	rprises
	QUANTITY	UNIT	ITEM		UNIT			ITEM	UNIT		ITEM
ITEM	& UNIT	COST	TOTAL	_	COS	Τ	•	TOTAL	COST		TOTAL
UNIT B: SUPPLEMENTAL BID ITEMS											
Remove, Dispose and Replace Reinforced Concrete     Pavement (6-inch), with or without asphalt overaly, Incl.     Cement Stabilized Subgrade (6-inch) (Minimum Bid     \$70/SY)	100 SY	\$ 70.00	\$ 7,000.	00	\$	70.00	\$	7,000.00	\$ 70.00	\$	7,000.00
Remove, Dispose and Replace Reinforced Concrete     Sidewalk (4-inch) (Minimum Bid \$60/SY)	100 SY	\$ 60.00	\$ 6,000.	00	\$ 6	60.00	\$	6,000.00	\$ 60.00	\$	6,000.00
6"x6" TS&V, Complete-in-Place, In Accordance with the Plans and Specifications	2 EA	\$ 1,800.00	\$ 3,600.	00	\$ 5,30	00.00	_\$	10,600.00	\$ 4,000.00	\$	8,000.00
4. 8"x8" TS&V, Complete-in-Place, In Accordance with the Plans and Specifications	2 EA	\$ 2,200.00	\$ 4,400.	00	\$ 5,60	00.00	_\$	11,200.00	\$ 4,500.00	\$	9,000.00
5. Block Sodding (Minimum Bid \$5/SY)	100 SY	\$ 5.00	\$ 500.	00	\$	5.00	\$	500.00	\$ 5.00	\$	500.00
6. Stage II Inlet Protection Barrier (Minimum Bid \$80/EA)	35 EA	\$ 80.00	\$ 2,800.	00	\$ 8	80.00	\$	2,800.00	\$ 80.00	\$	2,800.00
7. Extra Machine Excavation as Directed by the Engineer, Complete-in-Place, In Accordance with the Plans and Specifications (Minimum Bid \$10/CY)	100 CY	\$ 10.00	\$ 1,000.	00	\$	10.00	\$	1,000.00	\$ 10.00	\$	1,000.00
8. Extra Hand Excavation as Directed by the Engineer, Complete-in-Place, In Accordance with the Plans and Specifications (Minimum Bid \$15/CY)	100 CY	\$ 15.00	\$ 1,500.	00	\$	15.00	\$	1,500.00	\$ 15.00	\$	1,500.00
TOTAL, UNIT B			\$ 26,800.	00			\$	40,600.00		\$	35,800.00

Waterline Replacement - Phase 2

**Bid Tabulation** 

Bid Date: Wednesday, January 27, 2021

**BGE Job No. 8455-00** 

, = = : =			_ `	
Denotes Mathematical Errors		Android	l Const	ruciton
	QUANTITY	UNIT		ITEM
ITEM	& UNIT	COST		TOTAL
<u>SUMMARY</u>				
Unit A: Base Bid Items			\$	1,848,597.00
Unit B: Supplemental Bid Items			\$	26,800.00
TOTAL BID			\$	1,875,397.00

Statewide	Ser	vicves
UNIT		ITEM
COST		TOTAL
	\$	1,842,391.00
	\$	40,600.00
	\$	1,882,991.00

D. L. Elliott	Ent	erprises
UNIT		ITEM
COST		TOTAL
	\$	2,105,634.00
	\$	35,800.00
	\$	2,141,434.00

## Waterline Replacement - Phase 2

**Bid Tabulation** 

Bid Date: Wednesday, January 27, 2021

**BGE Job No. 8455-00** 

Denotes Mathematical Errors		Comple	te Cor	ncrete	Scohil Const	tructio	n Services	Re	sicom	
	QUANTITY	UNIT		ITEM	UNIT		ITEM	UNIT		ITEM
ITEM	& UNIT	COST		TOTAL	COST		TOTAL	COST		TOTAL
UNIT A: BASE BID ITEMS										
Mobilization; Demobilization; Bonds; Insurance	1 LS	\$ 100,000.00	\$	100,000.00	\$ 55,000.00	\$	55,000.00	\$ 83,000.00	\$	83,000.00
<ol> <li>Furnish, Install and Maintain Traffic Control Devices and appurtenances, in accordance with the Texas Manual on Uniform Traffic Control Devices (Latest Edition)</li> </ol>										
	1 LS	\$ 10,000.00	\$	10,000.00	\$ 5,000.00	\$	5,000.00	\$ 73,000.00	\$	73,000.00
Site Restoration Including Replacement of Traffic Signs, Irrigation Systems, Remove and Replace Fence, etc.										
	1 LS	\$ 10,000.00	\$	10,000.00	\$ 3,500.00	\$	3,500.00	\$ 106,000.00	\$	106,000.00
<ol> <li>C900-DR18 (class 235) P.V.C. Water Line (all depths), Trenchless Installation, (including bends, wyes, crosses, plugs and clamps, reducers and tees):</li> </ol>										
a. 4" Pipe - Restrained Joint	1,071 LF	\$ 35.00	\$	37,485.00	\$ 42.00	\$	44,982.00	\$ 28.00	\$	29,988.00
b. 6" Pipe - Restrained Joint	2,801 LF	\$ 40.00	\$	112,040.00	\$ 49.00	\$	137,249.00	\$ 34.00	\$	95,234.00
c. 6" Pipe - Restrained Joint with Steel Casing	212 LF	\$ 100.00	\$	21,200.00	\$ 106.00	\$	22,472.00	\$ 190.00	\$	40,280.00
d. 8" Pipe - Restrained Joint	5,962 LF	\$ 55.00	\$	327,910.00	\$ 61.00	\$	363,682.00	\$ 48.00	\$	286,176.00
e. 8" Pipe - Restrained Joint with Steel Casing	1,467 LF	\$ 150.00	\$	220,050.00	\$ 148.00	\$	217,116.00	\$ 240.00	\$	352,080.00
f. 12" Pipe - Restrained Joint	9,279 LF	\$ 75.00	\$	695,925.00	\$ 94.00	\$	872,226.00	\$ 72.00	\$	668,088.00
g. 12" Pipe - Restrained Joint with Steel Casing	463 LF	\$ 275.00	\$	127,325.00	\$ 168.00	\$	77,784.00	\$ 298.00	\$	137,974.00

## Waterline Replacement - Phase 2

**Bid Tabulation** 

Bid Date: Wednesday, January 27, 2021

**BGE Job No. 8455-00** 

Denotes Mathematical Errors		Complet		۱	Scohil Const	ructio	n Services	Re	sicom	
	QUANTITY	UNIT	ITEM	ľ	UNIT		ITEM	UNIT		ITEM
ITEM	& UNIT	COST	TOTAL		COST		TOTAL	COST		TOTAL
5. Gate Valve and Box: a. 6" Pipe	36 EA	\$ 900.00	\$ 32,400.00		\$ 1,050.00	\$	37,800.00	\$ 780.00	\$	28,080.00
b. 8" Pipe	28 EA	\$ 1,500.00	\$ 42,000.00		\$ 1,375.00	\$	38,500.00	\$ 1,000.00	\$	28,000.00
c. 12" Pipe	21 EA	\$ 4,000.00	\$ 84,000.00		\$ 2,250.00	\$	47,250.00	\$ 2,100.00	\$	44,100.00
6. Fire Hydrant (including cut-open leads; all depths):	31 EA	\$ 4,500.00	\$ 139,500.00		\$ 4,650.00	\$	144,150.00	\$ 2,850.00	\$	88,350.00
7. C900-DR18 (class 235) P.V.C. 6" Water Line with Steel Casing (all depths) for F.H. Leads, Trenchless Construction, Complete-in-Place, In Accordance with the Plans and Specifications	96 LF	\$ 50.00	\$ 4,800.00		\$ 125.00	\$	12,000.00	\$ 165.00	\$	15,840.00
8. 12" x 12" TS&V	1 EA	\$ 8,000.00	\$ 8,000.00		\$ 7,500.00	\$	7,500.00	\$ 9,000.00	\$	9,000.00
9. Cut, Plug and Abandon Existing 6" Waterline, Complete-in Place, In Accordance with the Plans and Specifications	- 3 EA	\$ 500.00	\$ 1,500.00		\$ 400.00	\$	1,200.00	\$ 600.00	\$	1,800.00
10. Cut, Plug and Abandon Existing 8" Waterline, Complete-in Place, In Accordance with the Plans and Specifications	- 5 EA	\$ 800.00	\$ 4,000.00	_	\$ 500.00	\$	2,500.00	\$ 800.00	\$	4,000.00
11. Cut, Plug and Abandon Existing 12" Waterline, Complete- in-Place, In Accordance with the Plans and Specifications	5 EA	\$ 1,200.00	\$ 6,000.00		\$ 650.00	\$	3,250.00	\$ 1,200.00	\$	6,000.00
12. 6" Wet Connection, Complete-in-Place, In Accordance with the Plans and Specifications	3 EA	\$ 1,000.00	\$ 3,000.00		\$ 500.00	\$	1,500.00	\$ 1,200.00	\$	3,600.00
13. 8" Wet Connection, Complete-in-Place, In Accordance with the Plans and Specifications	5 EA	\$ 1,200.00	\$ 6,000.00		\$ 700.00	\$	3,500.00	\$ 1,400.00	\$	7,000.00

## Waterline Replacement - Phase 2

Bid Tabulation Bid Date: Wednesday, January 27, 2021

**BGE Job No. 8455-00** 

Denotes Mathematical Errors			Complet	te Co	ncrete		Scohil Const	truction	on Services		Re	sicom	
	QUANTITY		UNIT		ITEM	ſ	UNIT		ITEM		UNIT		ITEM
ITEM	& UNIT		COST		TOTAL		COST		TOTAL		COST		TOTAL
<ol> <li>14. 12" Wet Connection, Complete-in-Place, In Accordance with the Plans and Specifications</li> </ol>	5 EA	\$	1,500.00	\$	7,500.00		\$ 900.00	\$	4,500.00	\$	2,600.00	\$	13,000.00
15. Remove and Salvage Existing Fire Hydrant, Complete-in- Place, In Accordance with the Plans and Specifications	20 54	Φ.	200.00	Ф	F 000 00		ф 450.00	Φ	4 250 00	Φ.	250.00	<b>r</b>	7.050.00
	29 EA	<b>D</b>	200.00	<u> </u>	5,800.00	ŀ	\$ 150.00	<u> </u>	4,350.00	\$	250.00	<u> </u>	7,250.00
16. Cut Ex. Valve Risers to be Abandoned Below Grade and Bury	70 EA	\$	500.00	\$	35,000.00		\$ 150.00	\$	10,500.00	\$	25.00	\$	1,750.00
<ol> <li>2-inch Blow-Off Valve with Box, Complete-in-Place, In Accordance with the Plans and Specifications</li> </ol>	7 EA	\$	250.00	\$	1,750.00		\$ 1,450.00	\$	10,150.00	\$	958.00	\$	6,706.00
18. Plug and Clamp Proposed 4" Waterline, Complete-in- Place, In Accordance with the Plans and Specifications	5 EA	\$	400.00	\$	2,000.00		\$ 400.00	\$	2,000.00	\$	400.00	\$	2,000.00
19. Plug and Clamp Proposed 6" Waterline, Complete-in- Place, In Accordance with the Plans and Specifications	1 EA	\$	700.00	\$	700.00		\$ 500.00	\$	500.00	\$	425.00	\$	425.00
20. Plug and Clamp Proposed 8" Waterline, Complete-in- Place, In Accordance with the Plans and Specifications	2 EA	\$	900.00	\$	1,800.00		\$ 650.00	\$	1,300.00	\$	500.00	\$	1,000.00
<ol> <li>Single Short Service Replacement Incl. Reconnect To Meter, Complete-in-Place, In Accordance with the Plans and Specifications</li> </ol>	128 EA	\$	600.00	\$	76,800.00		\$ 480.00	\$	61,440.00	\$	645.00	\$	82,560.00
22. Long Service Replacement Incl. Reconnect To Meter, Complete-in-Place, In Accordance with the Plans and Specifications	94 EA	\$	800.00	\$	75,200.00		\$ 600.00	\$	56,400.00	\$	922.00	\$	86,668.00
TOTAL, UNIT A				\$	2,199,685.00			\$	2,249,301.00			\$	2,308,949.00

## Waterline Replacement - Phase 2

**Bid Tabulation** 

Bid Date: Wednesday, January 27, 2021

**BGE Job No. 8455-00** 

Denotes Mathematical Errors		Comple	ete Conci	rete	Scohil Const	ruction	n Services	Re	sicom	
	QUANTITY	UNIT		ITEM	UNIT		ITEM	UNIT		ITEM
ITEM	& UNIT	COST		TOTAL	COST		TOTAL	COST		TOTAL
UNIT B: SUPPLEMENTAL BID ITEMS										
Remove, Dispose and Replace Reinforced Concrete     Pavement (6-inch), with or without asphalt overaly, Incl.     Cement Stabilized Subgrade (6-inch) (Minimum Bid     \$70/SY)	100 SY	\$ 75.00	\$	7,500.00	\$ 110.00	\$	11,000.00	\$ 70.00	\$	7,000.00
Remove, Dispose and Replace Reinforced Concrete Sidewalk (4-inch) (Minimum Bid \$60/SY)	100 SY	\$ 60.00	\$	6,000.00	\$ 60.00	\$	6,000.00	\$ 60.00	\$	6,000.00
<ol> <li>6"x6" TS&amp;V, Complete-in-Place, In Accordance with the Plans and Specifications</li> </ol>	2 EA	\$ 4,000.00	\$	8,000.00	\$ 3,800.00	_\$	7,600.00	\$ 4,400.00	\$	8,800.00
<ol> <li>8"x8" TS&amp;V, Complete-in-Place, In Accordance with the Plans and Specifications</li> </ol>	2 EA	\$ 4,500.00	\$	9,000.00	\$ 4,200.00	\$	8,400.00	\$ 5,300.00	\$	10,600.00
5. Block Sodding (Minimum Bid \$5/SY)	100 SY	\$ 5.00	\$	500.00	\$ 5.00	\$	500.00	\$ 5.00	\$	500.00
6. Stage II Inlet Protection Barrier (Minimum Bid \$80/EA )	35 EA	\$ 80.00	\$	2,800.00	\$ 80.00	\$	2,800.00	\$ 80.00	\$	2,800.00
7. Extra Machine Excavation as Directed by the Engineer, Complete-in-Place, In Accordance with the Plans and Specifications (Minimum Bid \$10/CY)	100 CY	\$ 10.00	\$	1,000.00	\$ 10.00	\$	1,000.00	\$ 10.00	\$	1,000.00
8. Extra Hand Excavation as Directed by the Engineer, Complete-in-Place, In Accordance with the Plans and Specifications (Minimum Bid \$15/CY)	100 CY	\$ 15.00	\$	1,500.00	\$ 15.00	\$	1,500.00	\$ 15.00	_\$	1,500.00
TOTAL, UNIT B			\$	36,300.00		\$	38,800.00		\$	38,200.00

Waterline Replacement - Phase 2

**Bid Tabulation** 

Bid Date: Wednesday, January 27, 2021

**BGE Job No. 8455-00** 

	Comp	lete Co	ncrete
QUANTITY	UNIT		ITEM
& UNIT	COST		TOTAL
		\$	2,199,685.00
		\$	36,300.00
		\$	2,235,985.00
-		QUANTITY UNIT	& UNIT COST

Scohil Construction Services										
UNIT		ITEM								
COST		TOTAL								
	•									
	\$	2,249,301.00								
	\$	38,800.00								
	\$	2,288,101.00								

Resicom											
UNIT		ITEM									
COST		TOTAL									
	\$	2,308,949.00									
	\$	38,200.00									
	\$	2,347,149.00									

## Water Line Replacement Phase 2

**Bid Tabulation** 

Bid Date: Wednesday, January 27, 2021

**BGE Job No. 7587-00** 

Denotes Mathematical Errors		DL Glover			Preferred Ind	d Industrial Contractors Eastex Ut			ility Construction	
	QUANTITY	UNIT	ITEM		UNIT	ITEM		UNIT		ITEM
ITEM	& UNIT	COST	TOTAL		COST	TOTAL		COST		TOTAL
UNIT A: BASE BID ITEMS										
1. Mobilization; Demobilization; Bonds; Insurance	1 LS	\$ 140,000.00	\$ 140,00	0.00	\$ 44,140.00	\$ 44,140.00	\$	79,600.00	<u>\$</u>	79,600.00
2. Furnish, Install and Maintain Traffic Control Devices and appurtenances, in accordance with the Texas Manual on Uniform Traffic Control Devices (Latest Edition)										
	1 LS	\$ 60,000.00	\$ 60,00	0.00	\$ 6,621.00	\$ 6,621.00	\$	25,000.00	\$	25,000.00
Site Restoration Including Replacement of Traffic Signs, Irrigation Systems, Remove and Replace Fence, etc.										
	1 LS	\$ 80,000.00	\$ 80,00	0.00	\$ 7,503.80	\$ 7,503.80	\$	15,000.00	\$	15,000.00
4. C900-DR18 (class 235) P.V.C. Water Line (all depths), Trenchless Installation, (including bends, wyes, crosses, plugs and clamps, reducers and tees):										
a. 4" Pipe - Restrained Joint	1,071 LF	\$ 40.00	\$ 42,84	0.00	\$ 30.90	\$ 33,093.90	\$	35.70	\$	38,234.70
b. 6" Pipe - Restrained Joint	2,801 LF	\$ 45.00	\$ 126,04	5.00	\$ 35.31	\$ 98,903.31	\$	50.57	\$	141,646.57
c. 6" Pipe - Restrained Joint with Steel Casing	212 LF	\$ 148.00	\$ 31,37	6.00	\$ 145.66	\$ 30,879.92	\$	165.00	\$	34,980.00
d. 8" Pipe - Restrained Joint	5,962 LF	\$ 55.00	\$ 327,91	0.00	\$ 48.55	\$ 289,455.10	\$	71.48	\$	426,163.76
e. 8" Pipe - Restrained Joint with Steel Casing	1,467 LF	\$ 186.00	\$ 272,86	2.00	\$ 198.63	\$ 291,390.21	\$	182.00	\$	266,994.00
f. 12" Pipe - Restrained Joint	9,279 LF	\$ 85.00	\$ 788,71	5.00	\$ 75.04	\$ 696,296.16	\$	118.93	_\$	1,103,551.47
g. 12" Pipe - Restrained Joint with Steel Casing	463 LF	\$ 241.00	\$ 111,58	3.00	\$ 251.60	\$ 116,490.80	\$	256.18	\$	118,611.34

## Water Line Replacement Phase 2

**Bid Tabulation** 

Bid Date: Wednesday, January 27, 2021

BGE Job No. 7587-00

Denotes Mathematical Errors		DL Glover		Ĭ	Preferred Industrial Contractors			Eastex Utili	ty Construction		
	QUANTITY	UNIT		ITEM	ı	UNIT		ITEM	UNIT	·	ITEM
ITEM	& UNIT	COST		TOTAL		COST		TOTAL	COST		TOTAL
5. Gate Valve and Box: a. 6" Pipe	36 EA	\$ 1,000.00	\$	36,000.00	-	\$ 2,383.56	\$	85,808.16	\$ 1,278.00	\$	46,008.00
b. 8" Pipe	28 EA	\$ 1,350.00	\$	37,800.00		\$ 3,531.20	\$	98,873.60	\$ 1,739.00	\$	48,692.00
c. 12" Pipe	21 EA	\$ 2,195.00	\$	46,095.00		\$ 5,738.20	\$	120,502.20	\$ 2,978.00	\$	62,538.00
6. Fire Hydrant (including cut-open leads; all depths):	31 EA	\$ 4,500.00	\$	139,500.00		\$ 6,621.00	\$	205,251.00	\$ 4,382.00	\$	135,842.00
7. C900-DR18 (class 235) P.V.C. 6" Water Line with Steel Casing (all depths) for F.H. Leads, Trenchless Construction, Complete-in-Place, In Accordance with the Plans and Specifications	96 LF	\$ 200.00	\$	19,200.00	_	\$ 145.66	\$	13,983.36	\$ 166.00	\$	15,936.00
8. 12" x 12" TS&V	1 EA	\$ 15,000.00	\$	15,000.00		\$ 9,269.40	\$	9,269.40	\$ 7,224.00	\$	7,224.00
9. Cut, Plug and Abandon Existing 6" Waterline, Complete-in Place, In Accordance with the Plans and Specifications	- 3 EA	\$ 1,250.00	\$	3,750.00	-	\$ 1,324.20	\$	3,972.60	\$ 1,138.00	\$	3,414.00
10. Cut, Plug and Abandon Existing 8" Waterline, Complete-in Place, In Accordance with the Plans and Specifications	- 5 EA	\$ 1,250.00	\$	6,250.00	_	\$ 2,207.00	\$	11,035.00	\$ 1,182.00	\$	5,910.00
11. Cut, Plug and Abandon Existing 12" Waterline, Complete- in-Place, In Accordance with the Plans and Specifications	5 EA	\$ 1,350.00	\$	6,750.00	-	\$ 3,089.80	\$	15,449.00	\$ 1,304.00	\$	6,520.00
12. 6" Wet Connection, Complete-in-Place, In Accordance with the Plans and Specifications	3 EA	\$ 1,250.00	\$	3,750.00		\$ 3,089.80	\$	9,269.40	\$ 1,917.00	\$	5,751.00
13. 8" Wet Connection, Complete-in-Place, In Accordance with the Plans and Specifications	5 EA	\$ 1,250.00	\$	6,250.00		\$ 3,972.60	\$	19,863.00	\$ 2,009.00	\$	10,045.00

## Water Line Replacement Phase 2

**Bid Tabulation** 

Bid Date: Wednesday, January 27, 2021

**BGE Job No. 7587-00** 

Denotes Mathematical Errors		DL	Glove	r		Preferred Ind	ustrial	Contractors	Eastex Utili	ty Cor	struction
	QUANTITY	UNIT		ITEM		UNIT		ITEM	UNIT		ITEM
ITEM	& UNIT	COST		TOTAL		COST		TOTAL	COST		TOTAL
14. 12" Wet Connection, Complete-in-Place, In Accordance with the Plans and Specifications	5 EA	\$ 1,250.00	\$	6,250.00	;	6,621.00	\$	33,105.00	\$ 2,229.00	\$	11,145.00
15. Remove and Salvage Existing Fire Hydrant, Complete-in- Place, In Accordance with the Plans and Specifications	29 EA	\$ 1,050.00	\$	30,450.00		132.42	\$	3,840.18	\$ 750.00	\$	21,750.00
16. Cut Ex. Valve Risers to be Abandoned Below Grade and Bury	70 EA	\$ 185.00	\$	12,950.00	;		\$	3,089.80	\$ 450.00	\$	31,500.00
17. 2-inch Blow-Off Valve with Box, Complete-in-Place, In Accordance with the Plans and Specifications	7 EA	\$ 1,150.00	\$	8,050.00	;	\$ 2,207.00	\$	15,449.00	\$ 1,498.00	\$	10,486.00
18. Plug and Clamp Proposed 4" Waterline, Complete-in- Place, In Accordance with the Plans and Specifications	5 EA	\$ 650.00	\$	3,250.00	<u>;</u>	1,765.60	\$	8,828.00	\$ 750.00	\$	3,750.00
19. Plug and Clamp Proposed 6" Waterline, Complete-in- Place, In Accordance with the Plans and Specifications	1 EA	\$ 1,250.00	\$	1,250.00	<u>;</u>	\$ 2,207.00	\$	2,207.00	\$ 750.00	\$	750.00
20. Plug and Clamp Proposed 8" Waterline, Complete-in- Place, In Accordance with the Plans and Specifications	2 EA	\$ 1,250.00	\$	2,500.00	<u> </u>	3,089.80	_\$_	6,179.60	\$ 750.00	\$	1,500.00
21. Single Short Service Replacement Incl. Reconnect To Meter, Complete-in-Place, In Accordance with the Plans and Specifications	128 EA	\$ 550.00	\$	70,400.00	<u> </u>	\$ 971.08	\$	124,298.24	\$ 975.00	\$	124,800.00
22. Long Service Replacement Incl. Reconnect To Meter, Complete-in-Place, In Accordance with the Plans and Specifications	94 EA	\$ 750.00	\$	70,500.00	;	\$ 2,118.72	\$	199,159.68	\$ 2,353.00	\$	221,182.00
TOTAL, UNIT A			\$	2,507,276.00			\$	2,604,207.42		\$	3,024,524.84

## Water Line Replacement Phase 2

**Bid Tabulation** 

Bid Date: Wednesday, January 27, 2021

**BGE Job No. 7587-00** 

Denotes Mathematical Errors		DL Glover			Preferred Industrial Contractors			,			onstruction	
	QUANTITY	UNIT	ITEM		UNIT		ITEM		UNIT		ITEM	
ITEM	& UNIT	COST	TOTAL	_	COST		TOTAL		COST		TOTAL	
UNIT B: SUPPLEMENTAL BID ITEMS												
Remove, Dispose and Replace Reinforced Concrete Pavement (6-inch), with or without asphalt overaly, Incl. Cement Stabilized Subgrade (6-inch) (Minimum Bid \$70/SY)	100 SY	\$ 100.00	\$ 10,000.0	00	\$ 70.00	_ \$	7,000.00	\$	500.00	\$	50,000.00	
Remove, Dispose and Replace Reinforced Concrete Sidewalk (4-inch) (Minimum Bid \$60/SY)	100 SY	\$ 68.00	\$ 6,800.0	00	\$ 60.00	\$	6,000.00	\$	350.00	\$	35,000.00	
6"x6" TS&V, Complete-in-Place, In Accordance with the Plans and Specifications	2 EA	\$ 7,500.00	\$ 15,000.0	00	\$ 6,500.00	\$	13,000.00	\$	5,274.00	\$	10,548.00	
4. 8"x8" TS&V, Complete-in-Place, In Accordance with the Plans and Specifications	2 EA	\$ 9,500.00	\$ 19,000.0	00	\$ 8,500.00	\$	17,000.00	\$	6,400.00	\$	12,800.00	
5. Block Sodding (Minimum Bid \$5/SY)	100 SY	\$ 6.50	\$ 650.0	00	\$ 5.00	\$	500.00	\$	25.00	\$	2,500.00	
6. Stage II Inlet Protection Barrier (Minimum Bid \$80/EA)	35 EA	\$ 80.00	\$ 2,800.0	00	\$ 80.00	\$	2,800.00	\$	115.00	_\$	4,025.00	
7. Extra Machine Excavation as Directed by the Engineer, Complete-in-Place, In Accordance with the Plans and Specifications (Minimum Bid \$10/CY)	100 CY	\$ 10.00	\$ 1,000.0	00	\$ 10.00	_\$	1,000.00	\$	10.00	\$	1,000.00	
8. Extra Hand Excavation as Directed by the Engineer, Complete-in-Place, In Accordance with the Plans and Specifications (Minimum Bid \$15/CY)	100 CY	\$ 15.00	\$ 1,500.C	00	\$ 15.00	\$	1,500.00	\$	15.00	\$	1,500.00	
TOTAL, UNIT B			\$ 56,750.0	00		\$	48,800.00			\$	117,373.00	

## Water Line Replacement Phase 2

**Bid Tabulation** 

Bid Date: Wednesday, January 27, 2021

**BGE Job No. 7587-00** 

Denotes Mathematical Errors		D	L Glove	er
	QUANTITY	UNIT		ITEM
ITEM	& UNIT	COST		TOTAL
SUMMARY				
Unit A: Base Bid Items			\$	2,507,276.00
Unit B: Supplemental Bid Items			\$	56,750.00
TOTAL BID			\$	2,564,026.00

Preferred Indus	trial	Contractors
UNIT		ITEM
COST		TOTAL
	\$	2,604,207.42
	\$	48,800.00
	\$	2,653,007.42

Eastex Utility Construction											
UNIT		ITEM									
COST		TOTAL									
	\$	3,024,524.84									
	\$	117,373.00									
	\$	3,141,897.84									